

## BUY OUT AGREEMENT

Dylan Peyton, LLC , a Texas limited liability company hereinafter referred to as DP, entered into an Exploration Agreement with an effective date of January 31, 2006 with Lexington Oil & Gas Ltd., Co., an Oklahoma limited liability company hereinafter referred to as L XO. The Exploration Agreement, which involved land and leases in Hughes and McIntosh Counties in Oklahoma, is incorporated into and made a part of this Agreement as if fully set forth herein. As a result of the Exploration Agreement, DP and L XO share an interest in oil and gas leases listed in Exhibit "A" attached hereto as well as working interest in several producing wells. Paluca Energy, L.L.C., referred to as "Paluca", an Oklahoma limited liability company, was subsequently assigned an interest in some or all of the leases and wells by L XO. DP, L XO and Paluca, collectively referred to as "the parties" now desire to end their common interests under the Exploration Agreement.

To that end, L XO and Paluca desire to sell to DP their interest in the oil and gas leases, which are more fully described in Exhibit "A", less and except the leases in Section 10 and 15-5N-11E and Section 34-6N-11E all in Hughes County, Oklahoma. In addition, L XO and Paluca desire to sell to DP their interest in the wells and all pipeline and equipment related to the drilling and production of the wells, which are more fully described in Exhibit "B" and "C" attached hereto and made a part hereof. DP desires to buy L XO's and Paluca's interests described in Exhibits "A", "B", and "C" attached hereto.

In consideration of the premises and the mutual covenants and agreements set out in this Buy Out Agreement, hereinafter referred to as Buy Out, the parties agree as follows:

### I. Terms

L XO currently has an outstanding balance owed to DP and its agents, successors, assigns or contractors, for the drilling and production of the wells listed on Exhibit "B". L XO and Paluca agree to convey to DP all of their interest in Exhibit "B" in exchange for which DP agrees to assume all the debt and liabilities of the same, whether billed to L XO and its affiliates or to DP, subject to the terms of this Buy Out.

DP owes L XO and Paluca for past production on the wells and for work related to the development of the interests in the Exploration Agreement. DP agrees to convey to L XO, from the interest it currently owns and from the interest received in the Buy Out, a proportionately reduced two percent (2%) of 8/8ths overriding royalty interest in each borehole only of the wells listed in Exhibit "B" in exchange for which L XO and its agents, successors, assigns and contractors will write off the debt it is owed and sign over its working interest revenue in the same wells.

### II. Fix and Betsey

L XO has received an offer from Panther Energy, Inc. to sell its working and leasehold interest in the Fix #1-14 and the Betsey #1-23 for \$250 per acre. L XO and Paluca agree to sell their interests to DP for the same consideration as offered by Panther Energy, including the operations of the wells. DP agrees to buy L XO's and Paluca's interests in the wells, leases, pipelines, and equipment related thereto which are described in Exhibit "C" and to pay for same on the basis of \$250 per acre upon execution of this Agreement.

### III. Ellis #1-15

The OCC has brought legal actions against L XO, as Operator of the Ellis #1-15 well more particularly described in Exhibit "D". Because of the immediacy involved, L XO will assume full liability of the plugging of this well in order to be able to negotiate with the OCC. DP agrees to assign all of its rights and liabilities under the wellbore to L XO. This Agreement shall serve as the assignment in the event a separate document is not executed and filed.

### IV. Assignment

Concurrent with the signing of this document, L XO and Paluca agree to execute an Assignment conveying to DP all their leasehold interests, working interests, and interests in equipment related to the drilling and production of the wells in Exhibit "B" and "C" and all of their leasehold interests in Exhibit "A", less Sections 10 and 15-5N-11E and Section 34-6N-11E all in Hughes County, Oklahoma, but including any rights-of-way, pipelines, and contracts. Likewise, DP agrees to execute an Assignment of Overriding Royalty Interest conveying to L XO the overriding royalty interest described in Section I above

described in Exhibit "B". DP agrees to execute an Assignment of its interest in the ELLs #1-15 to L XO at the time of execution of this Agreement.

#### V. Operations

L XO will have all of its files related to the wells in Exhibits "B" and "C" boxed and ready for DP to take possession upon the signing of this Buy Out. DP may pick up the files any time during regular business hours.

#### VI. Effective Date

This Buy Out Agreement is entered into the date shown below but shall be effective as of August 31, 2007.

DYLAN PEYTON, LLC

LEXINGTON OIL & GAS LTD., CO.

\_\_\_\_\_  
Grant Atkins, President

PALUCA ENERGY, L.L.C.

\_\_\_\_\_  
Douglas E. Humphreys, Manager

STATE OF TEXAS                    )  
  ) ss  
COUNTY OF                        )

Before me, a Notary Public in and for said county and state, on this \_\_\_\_ day of \_\_\_\_\_, 2007, personally appeared \_\_\_\_\_, to me known to be the identical person who subscribed the name of the maker thereof to the foregoing instrument as its \_\_\_\_\_ and acknowledged to me that he executed the same as his free and voluntary act and deed, and as the free and voluntary act and deed of Dylan Peyton, LLC, for the uses and purposes therein set forth.

\_\_\_\_\_  
Notary Public  
Comm. #

My Commission expires: \_\_\_\_\_

STATE OF WASHINGTON            )  
  ) ss  
COUNTY OF                        )

Before me, a Notary Public in and for said county and state, on this \_\_\_\_ day of \_\_\_\_\_, 2007, personally appeared \_\_\_\_\_, to me known to be the identical person who subscribed the name of the maker thereof to the foregoing instrument as its \_\_\_\_\_ and acknowledged to me that he executed the same as his free and voluntary act and deed, and as the free and voluntary act and deed of Lexington Oil & Gas Ltd., Co., for the uses and purposes therein set forth.

\_\_\_\_\_  
Notary Public  
Comm. #

My Commission expires: \_\_\_\_\_

STATE OF OKLAHOMA            )  
  ) ss  
COUNTY OF HUGHES            )

Before me, a Notary Public in and for said county and state, on this \_\_\_\_ day of \_\_\_\_\_, 2007, personally appeared Douglas E. Humphreys, to me known to be the identical person who subscribed the name of the maker thereof to the foregoing instrument as Its Manager and acknowledged to me that he executed the same as his free and voluntary act and deed, and as the free and voluntary act and deed of Paluca Energy, L.L.C. for the uses and purposes therein set forth.

\_\_\_\_\_  
Notary Public  
Comm. #

My Commission expires: \_\_\_\_\_

# ASSIGNMENT

## KNOW ALL PERSONS BY THESE PRESENTS

THAT, WHEREAS, **Dylan Peyton, L.L.C.**, a Texas limited liability company, 2602 McKinney Ave., Ste. 305, Dallas, Texas 75204 (hereinafter called Assignor), is the owner of a working interest in the Ellis #1-15 well in Hughes County, Oklahoma and more particularly described as Section 15-5N-11E Hughes County, Oklahoma, and hereinafter referred to as the "Well"

NOW, THEREFORE, for and in consideration of the sum of Ten Dollars (\$10.00) and other valuable consideration paid by Assignees, the receipt and sufficiency of which is hereby acknowledged, Assignor does hereby sell, transfer, set over and assign to Assignees, **Lexington Oil & Gas Ltd., Co.**, an Oklahoma limited liability company, ("LXO"), P. O. Box 812, Holdenville, Oklahoma 74848, and **Paluca Energy, L.L.C.**, an Oklahoma limited liability company, P. O. Box 2, Holdenville, Oklahoma 74848, all of Assignor's undivided right, title, and interest in and to the above described Well together with the rights incident thereto, the personal property thereon, appurtenant thereto, or used or obtained in connection with the Well.

This Assignment is made without warranty, either express or implied, except Assignor does hereby warrant that the interest herein assigned are free and clear of all liens, claims, encumbrances and mortgages by, through or under Assignor, but not otherwise.

This Assignment shall be binding upon and inure to the benefit of the Assignor and Assignees and their respective successors and assigns, personal representatives, administrators, executors, and devisees.

This Assignment is made effective as of September 1, 2007

Dated this 29<sup>th</sup> day of August, 2007.

Dylan Peyton, L.L.C.

By: 

STATE OF ~~TEXAS~~ <sup>OKLAHOMA</sup> )  
 ) ss  
COUNTY OF ~~HUGHES~~ )


Before me, a Notary Public in and for said county and state, on this 29<sup>th</sup> day of August, 2007, personally appeared Jim McGowan, to me known to be the identical person who subscribed the name of the maker thereof to the foregoing instrument as its Mr/Mgr and acknowledged to me that he executed the same as his free and voluntary

Assn of  
Ellis

act and deed, and as the free and voluntary act and deed of Dylan Peyton, L.L.C. for the uses and purposes therein set forth.

My Commission expires



  
Notary Public – Commission No.

# ASSIGNMENT

KNOW ALL PERSONS BY THESE PRESENTS:

THAT, WHEREAS, **Lexington Oil & Gas Ltd., Co.**, an Oklahoma limited liability company, P. O. Box 812, Holdenville, Oklahoma 74848, **Paluca Energy, L.L.C.**, an Oklahoma limited liability company, P. O. Box 2, Holdenville, Oklahoma 74848, **Pierco Petroleum, Inc.**, an Oklahoma corporation, P. O. Box 470, Holdenville, Oklahoma 74848, **Alexander Cox**, 755 Burrard Street, Ste. 428, Vancouver, British Columbia, Canada V6Z 1X6, **Otto Boffo**, 4695 East Hastings Street, Ste. 201, Burnaby, British Columbia, Canada V5C 2K6, **Newport Capital Corp.**, Rennweg 28, CH-8001, Zurich, Switzerland, **Vincenzo Aballini**, 2187 Argyle Avenue, West Vancouver, British Columbia, Canada V7V 1A4, and **Caroline Levy**, 13303 25<sup>th</sup> Avenue, Surrey, British Columbia, Canada V4P 1Y6, (hereinafter called Assignors), are the owners of 95% working interest in the wells in Pittsburg County, Oklahoma and more particularly described as follows:

SECTION 2-T8N-R17E:                      Kellster #1-2  
    Kyndal #2-2  
    Bryce #3-2  
    Caleigh #4-2

hereinafter collectively referred to as the "Leases".

NOW, THEREFORE, for and in consideration of the sum of Ten Dollars (\$10 00) and other valuable consideration paid by Assignees, the receipt and sufficiency of which is hereby acknowledged, Assignors do hereby sell, transfer, set over and assign to Assignee, **Avatar Energy, L.L.C.**, a Texas limited liability company, 2602 McKinney Avenue, Ste. 305, Dallas, Texas 75204, all of Assignor's undivided right, title, and interest in and to the above described Leases together with the rights incident thereto, the personal property thereon, appurtenant thereto, or used or obtained in connection with the Leases and land.

This Assignment is made without warranty, either express or implied, except Assignors do hereby warrant that the interest herein assigned are free and clear of all liens, claims, encumbrances and mortgages by, through or under Assignors, but not otherwise.

This Assignment shall be binding upon and inure to the benefit of the Assignors and Assignee and their respective successors and assigns, personal representatives, administrators, executors, and devisees.

This Assignment is made effective as of September 1, 2007 ~~the date of first production from the first well drilled during the term of the Leases~~ *D.H.*


This Assignment may be executed in any number of counterparts, each of which shall be considered an original for all purposes, and all counterparts together shall be deemed one and the same Agreement.

Dated this \_\_\_\_ day of August, 2007.

Lexington Oil & Gas Ltd , Co

Paluca Energy, L.L.C

By \_\_\_\_\_  
                     Grant Atkins, President

By:   
                     Douglas E. Humphreys, Manager

Pierco Petroleum, Inc.

Alexander Cox

By \_\_\_\_\_  
                     Robert Harris, President

Alexander Cox

Otto Boffo

Vincenzo Aballini

Otto Boffo

Vincenzo Aballini

Newport Capital

Caroline Levy

By

Brent Pierce

Caroline Levy


STATE OF OKLAHOMA )  
 ) ss  
COUNTY OF HUGHES )

Before me, a Notary Public in and for said county and state, on this 29 day of Aug, 2007, personally appeared Douglas E. Humphreys, to me known to be the identical person who subscribed the name of the maker thereof to the foregoing instrument as Manager of Paluca Energy, L.L.C. and acknowledged to me that he executed the same as his free and voluntary act and deed, and as the free and voluntary act and deed of such corporation, for the uses and purposes therein set forth.

My Commission expires

STATE OF

COUNTY OF )



*Patti Armstrong*  
Notary Public – Commission No

Before me, a Notary Public in and for said county and state, on this \_\_\_\_ day of \_\_\_\_\_, 2007, personally appeared Grant Atkins, to me known to be the identical person who subscribed the name of the maker thereof to the foregoing instrument as President of Lexington Oil & Gas Ltd., Co. and acknowledged to me that he executed the same as his free and voluntary act and deed, and as the free and voluntary act and deed of such corporation, for the uses and purposes therein set forth

My Commission expires

STATE OF )

COUNTY OF )

) ss  
)

Notary Public – Commission No

Before me, a Notary Public in and for said county and state, on this \_\_\_\_ day of \_\_\_\_\_, 2007, personally appeared Robert Harris, to me known to be the identical person who subscribed the name of the maker thereof to the foregoing instrument as President of Pierco Petroleum, Inc. and acknowledged to me that he executed the same as his free and voluntary act and deed, and as the free and voluntary act and deed of such corporation, for the uses and purposes therein set forth.

My Commission expires

Notary Public – Commission No

**ASSIGNMENT****KNOW ALL PERSONS BY THESE PRESENTS:**

THAT, WHEREAS, Lexington Oil & Gas Ltd., Co., an Oklahoma limited liability company, P. O. Box 812, Holdenville, Oklahoma 74848, Paluca Energy, L.L.C., an Oklahoma limited liability company, P. O. Box 2, Holdenville, Oklahoma 74848, Penco Petroleum, Inc., an Oklahoma corporation, P. O. Box 470, Holdenville, Oklahoma 74848, Alexander Cox, 755 Burrard Street, Ste. 428, Vancouver, British Columbia, Canada V6Z 1X6, Otto Boffo, 4695 East Hastings Street, Ste. 201, Burnaby, British Columbia, Canada V5C 2K6, Newport Capital Corp., Rennweg 28, CH-8001, Zurich, Switzerland, Vincenzo Abellini, 2187 Argyle Avenue, West Vancouver, British Columbia, Canada V7V 1A4, and Caroline Levy, 13303 25<sup>th</sup> Avenue, Surrey, British Columbia, Canada V4P 1Y6, (hereinafter called Assignors), are the owners of 95% working interest in the wells in Pittsburg County, Oklahoma and more particularly described as follows:

SECTION 2-T8N-R17E:           Kellster #1-2  
                                  Kyndal #2-2  
                                  Bryce #3-2  
                                  Caleigh #4-2

hereinafter collectively referred to as the "Leases".

NOW, THEREFORE, for and in consideration of the sum of Ten Dollars (\$10.00) and other valuable consideration paid by Assignees, the receipt and sufficiency of which is hereby acknowledged, Assignors do hereby sell, transfer, set over and assign to Assignee, Avatar Energy, L.L.C., a Texas limited liability company, 2602 McKinney Avenue, Ste. 305, Dallas, Texas 75204, all of Assignor's undivided right, title, and interest in and to the above described Leases together with the rights incident thereto, the personal property thereon, appurtenant thereto, or used or obtained in connection with the Leases and land.

This Assignment is made without warranty, either express or implied, except Assignors do hereby warrant that the interest herein assigned are free and clear of all liens, claims, encumbrances and mortgages by, through or under Assignors, but not otherwise.

This Assignment shall be binding upon and inure to the benefit of the Assignors and Assignee and their respective successors and assigns, personal representatives, administrators, executors, and devisees.

This Assignment is made effective as of the date of first production from the first well drilled during the term of the Leases.

This Assignment may be executed in any number of counterparts, each of which shall be considered an original for all purposes, and all counterparts together shall be deemed one and the same Agreement.

Dated this 29 day of August, 2007.

Lexington Oil & Gas Ltd., Co.

Paluca Energy, L.L.C.

By: 

Grant Atkins, President

By: \_\_\_\_\_

Douglas E. Humphreys, Manager



Pierco Petroleum, Inc.

By: [Signature]  
Robert Harris, President

Otto Boffo

[Signature]  
Otto Boffo

Newport Capital

By: [Signature]  
Brent Pierce

Alexander Cox

[Signature]  
Alexander Cox

Vincenzo Aballini

[Signature]  
Vincenzo Aballini

Caroline Levy

[Signature]  
Caroline Levy  
for Carol Levy

STATE OF OKLAHOMA )  
 ) ss  
COUNTY OF HUGHES )

Before me, a Notary Public in and for said county and state, on this \_\_\_\_\_ day of \_\_\_\_\_, 2007, personally appeared Douglas E. Humphreys, to me known to be the identical person who subscribed the name of the maker thereof to the foregoing instrument as Manager of Paluca Energy, L.L.C. and acknowledged to me that he executed the same as his free and voluntary act and deed, and as the free and voluntary act and deed of such corporation, for the uses and purposes therein set forth.

\_\_\_\_\_  
Notary Public - Commission No.

My Commission expires: \_\_\_\_\_

STATE OF Washington )  
 ) ss  
COUNTY OF Whatcom )

Before me, a Notary Public in and for said county and state, on this 29 day of August, 2007, personally appeared Grant Atkins, to me known to be the identical person who subscribed the name of the maker thereof to the foregoing instrument as President of Lexington Oil & Gas Ltd., Co. and acknowledged to me that he executed the same as his free and voluntary act and deed, and as the free and voluntary act and deed of such corporation, for the uses and purposes therein set forth.

[Signature]  
Notary Public - Commission No.  
[Circular Notary Seal: STEPHANIE M. ECHERT, NOTARY PUBLIC, STATE OF WASHINGTON, 9-9-07]

My Commission expires: 9-9-07

STATE OF WASHINGTON )  
COUNTY OF WHATCOM ) ss

Before me, a Notary Public in and for said county and state, on this 29 day of August, 2007, personally appeared Robert Harris, to me known to be the identical person who subscribed the name of the maker thereof to the foregoing instrument as President of Piero Petroleum, Inc. and acknowledged to me that he executed the same as his free and voluntary act and deed, and as the free and voluntary act and deed of such corporation, for the uses and purposes therein set forth.

My Commission expires: 9-9-07

Notary Public: Commission No.

STENOGRAPHY  
COMM. EXPIRES  
NOTARY  
PUBLIC  
STATE OF WASHINGTON  
9-9-07

STATE OF WASHINGTON )  
 ) ss  
COUNTY OF WHATCOM )

Before me, a Notary Public in and for this state, on this 29 day of August, 2007, personally appeared Alexander Cox, to me known to be the identical person who subscribed the name of the maker thereof to the foregoing instrument and acknowledged to me that he executed the same as his free and voluntary act and deed for the uses and purposes therein set forth.

My Commission expires: 9-9-07

NOTARY PUBLIC  
STATE OF WASHINGTON  
6-2-07  
Notary Public - Commission No. \_\_\_\_\_  
*Stephen M. Chert*

STATE OF WASHINGTON )  
COUNTY OF WHATCOM ) ss

Before me, a Notary Public in and for this state, on this 29 day of August, 2007, personally appeared Otto Boffo, to me known to be the identical person who subscribed the name of the maker thereof to the foregoing instrument and acknowledged to me that he executed the same as his free and voluntary act and deed for the uses and purposes therein set forth.

My Commission expires: 9-9-07

Notary Public to Commission No. 8-8-07

STATE OF WASHINGTON )  
COUNTY OF WHATCOM ) ss

Before me, a Notary Public in and for this state, on this 29 day of August, 2007, personally appeared Vincenzo Aballini, to me known to be the identical person who subscribed the name of the maker thereof to the foregoing instrument and acknowledged to me that he executed the same as his free and voluntary act and deed for the uses and purposes therein set forth.


STATE OF WASHINGTON )

) ss

COUNTY OF WHATCOM )

Before me, a Notary Public in and for said county and state, on this 29 day of August, 2007, personally appeared Brent Pierce, to me known to be the identical person who subscribed the name of the maker thereof to the foregoing instrument as \_\_\_\_\_ of Newport Capital and acknowledged to me that he executed the same as his free and voluntary act and deed, and as the free and voluntary act and deed of such corporation, for the uses and purposes therein set forth.

My Commission expires:

9.9.07


STATE OF WASHINGTON )

) ss




COUNTY OF WHATCOM )

Before me, a Notary Public in and for this state, on this 29 day of August, 2007, personally appeared Caroline Levy, to me known to be the identical person who subscribed the name of the maker thereof to the foregoing instrument and acknowledged to me that he executed the same as his free and voluntary act and deed for the uses and purposes therein set forth.

My Commission expires:

9.9.07

On this \_\_\_\_ day of August, 2007, Avatar Energy, LLC, Ada Energy Services, LLC and Faith Production, LLC accepted payment of \$114,186.00 for payment in full of the debt to Deuce Trading LLC. Oak Hills Drilling & Operating, LLC, and its agents and affiliates are hereby released from all liability from Deuce Trading LLC as a result of payment of the outstanding debt.

  
\_\_\_\_\_  
Avatar Energy, LLC  
\_\_\_\_\_  
Ada Energy Services, LLC  
\_\_\_\_\_  
Faith Production, LLC

**ASSIGNMENT**

KNOW ALL PERSONS BY THESE PRESENTS:

THAT WHEREAS, **Lexington Oil & Gas Ltd., Co.**, P. O. Box 812, Holdenville, OK 74848, and **Paluca Energy, L.L.C.**, P. O. Box 2, Holdenville, OK 74848, (hereinafter called Assignors), are the owners of oil and gas leases described in Exhibit "A" and covering property situated in Hughes and McIntosh Counties, State of Oklahoma, and hereinafter referred to as the "Leases".

NOW THEREFORE, for and in consideration of the sum of Ten Dollars (\$10.00) and other good and valuable consideration paid by **Avatar Energy, LLC**, a Texas limited liability company whose address is 2602 McKinney Ave., Ste. 305, Dallas, TX 75204 (hereinafter called Assignee), the receipt and sufficiency of which is hereby acknowledged, Assignors do hereby grant, sell, transfer, set over and assign to Assignee all their interest in the Leases above described

The terms hereof shall extend to and be binding upon the parties hereto, their heirs, legal representatives, successors and assigns.

This Assignment is made without warranty, either express or implied, except Assignors do hereby warrant that the interest herein assigned are free and clear of all liens, claims, encumbrances and mortgages by, through or under Assignor, but not otherwise.


The effective date of this Assignment shall be the 1<sup>st</sup> day of September, 2007.

Dated this 29<sup>th</sup> day of August, 2007.

PALUCA ENERGY, L.L.C

LEXINGTON OIL & GAS LTD., CO.

By

  
Douglas E. Humphreys, Manager

By

\_\_\_\_\_  
Grant Atkins, President

STATE OF WASHINGTON )  
 ) ss  
COUNTY OF WHATCOM )

Before me, the undersigned a Notary Public, in and for said County and State on this \_\_\_\_\_ day of \_\_\_\_\_, 2007, personally appeared Grant Atkins, to me known to be the identical person who subscribed the name of the maker thereof to the foregoing instrument as its President and acknowledged to me that he executed the same as his free and voluntary act and deed and as the free and voluntary act and deed of such corporation, for the uses and purposes therein set forth

Given under my hand and seal of office the day and year last above written.

\_\_\_\_\_  
Notary Public


My Commission expires

\_\_\_\_\_  
STATE OF OKLAHOMA )  
 ) ss  
COUNTY OF HUGHES )

29 Before me, the undersigned a Notary Public, in and for said County and State on this day of Aug., 2007, personally appeared Douglas E. Humphreys, to me

known to be the identical person who subscribed the name of the maker thereof to the foregoing instrument as its Manager and acknowledged to me that he executed the same as his free and voluntary act and deed and as the free and voluntary act and deed of such corporation, for the uses and purposes therein set forth.

Given under my hand and seal of office the day and year last above written.

  
Notary Public

My Commission Expires



## EXHIBIT "A"

Section 6, Township 5 North, Range 11 East, Hughes County, Oklahoma

BOOK/PAGE: 997/560  
 LESSOR: Sharon K. Stonecipher and Charles E. Stonecipher, H&W  
 LESSEE: Land Services, Inc.  
 DATED: 3/19/2004  
 DESCRIPTION: SE/4 of Lot 1 and the N/2 NE/4 SE/4 NE/4  
 NET ACRES: 0.416675

BOOK/PAGE: 997/568  
 LESSOR: Ava L. Sawyer, a married woman dealing in her sole and separate property  
 LESSEE: Land Services, Inc.  
 DATED: 3/19/2004  
 DESCRIPTION: SE/4 of Lot 1 and the N/2 NE/4 SE/4 NE/4  
 NET ACRES: 0.416675

BOOK/PAGE: 996/368  
 LESSOR: Linher Ray Spruill and Doris L. Spruill, H/W  
 LESSEE: Land Services, Inc.  
 DATED: 3/19/2004  
 DESCRIPTION: SE/4 of Lot 1 and the N/2 NE/4 SE/4 NE/4  
 NET ACRES: 0.416675

BOOK/PAGE: 996/372  
 LESSOR: Alvin L. Orr, a married man dealing in his sole and separate property  
 LESSEE: Land Services, Inc.  
 DATED: 3/19/2004  
 DESCRIPTION: SE/4 of Lot 1 and the N/2 NE/4 SE/4 NE/4  
 NET ACRES: 0.416675

BOOK/PAGE: 996/370  
 LESSOR: Thomas C. Little and Yvonne Little, H&W  
 LESSEE: Land Services, Inc.  
 DATED: 3/19/2004  
 DESCRIPTION: SE/4 of Lot 1 and the N/2 NE/4 SE/4 NE/4  
 NET ACRES: 1.6666

BOOK/PAGE: 996/364  
 LESSOR: Nona Baker, a single woman  
 LESSEE: Land Services, Inc.  
 DATED: 3/19/2004  
 DESCRIPTION: E/2 NE/4 SE/4 less and except 2.25 acres for C.R.I.&P. Railroad Right-of-Way and the SW/4 NE/4 SE/4 and the S/2 NW/4 SE/4 and the S/2 SE/4  
 NET ACRES: 0.5332

000340

BOOK/PAGE: 996/371  
 LESSOR: Robert A. Holman, a married man dealing in his sole and separate property  
 LESSEE: Land Services, Inc.  
 DATED: 3/19/2004  
 DESCRIPTION: E/2 NE/4 SE/4 less and except 2.25 acres for C.R.I. & P. Railroad Right-of-Way and the SW/4 NE/4 SE/4 and the S/2 NW/4 SE/4 and the S/2 SE/4  
 NET ACRES: 0.0665

BOOK/PAGE: 996/358  
 LESSOR: Bobby Edward Holman, a married man dealing in his sole and separate property  
 LESSEE: Land Services, Inc.  
 DATED: 3/19/2004  
 DESCRIPTION: E/2 NE/4 SE/4 less and except 2.25 acres for C.R.I. & P. Railroad Right-of-Way and the SW/4 NE/4 SE/4 and the S/2 NW/4 SE/4 and the S/2 SE/4  
 NET ACRES: 0.1333

BOOK/PAGE: 996/362  
 LESSOR: Jerry D. Wilson, a single man  
 LESSEE: Land Services, Inc.  
 DATED: 3/19/2004  
 DESCRIPTION: E/2 NE/4 SE/4 less and except 2.25 acres for C.R.I. & P. Railroad Right-of-Way and the SW/4 NE/4 SE/4 and the S/2 NW/4 SE/4 and the S/2 SE/4  
 NET ACRES: 0.2666

BOOK/PAGE: 996/356  
 LESSOR: Roldon Baker, a widower  
 LESSEE: Land Services, Inc.  
 DATED: 3/19/2004  
 DESCRIPTION: E/2 NE/4 SE/4 less and except 2.25 acres for C.R.I. & P. Railroad Right-of-Way and the SW/4 NE/4 SE/4 and the S/2 NW/4 SE/4 and the S/2 SE/4  
 NET ACRES: 0.5332

BOOK/PAGE: 996/360  
 LESSOR: Mary Foster, F/K/A Mary Baker, a married woman doing business in her sole and separate property  
 LESSEE: Land Services, Inc.  
 DATED: 3/19/2004  
 DESCRIPTION: E/2 NE/4 SE/4 less and except 2.25 acres for C.R.I. & P. Railroad Right-of-Way and the SW/4 NE/4 SE/4 and the S/2 NW/4 SE/4 and the S/2 SE/4  
 NET ACRES: 0.2666

BOOK/PAGE: 996/366  
 LESSOR: Holly A. Mertens, F/K/A Holly A. West, a married woman dealing in her sole and separate property  
 LESSEE: Land Services, Inc.  
 DATED: 4/8/2004  
 DESCRIPTION: E/2 NE/4 SE/4 less and except 2.25 acres for C.R.I. & P. Railroad Right-of-Way and the SW/4 NE/4 SE/4 and the S/2 NW/4 SE/4 and the S/2 SE/4  
 NET ACRES: 34.5835

BOOK/PAGE: 997/556  
 LESSOR: Gary Martin Cummand  
 LESSEE: Land Services, Inc.  
 DATED: 3/19/2004  
 DESCRIPTION: E/2 NE/4 SE/4 less and except 2.25 acres for C.R.I. & P. Railroad Right-of-Way and the SW/4 NE/4 SE/4 and the S/2 NW/4 SE/4 and the S/2 SE/4  
 NET ACRES: 1.9805



BOOK/PAGE: 397/574  
 LESSOR: Clarence Edward Reynolds, a single man  
 LESSEE: Land Services, Inc.  
 DATED: 3/19/2004  
 DESCRIPTION: E/2 NE/4 SE/4 less and except 2.25 acres for C.R.I.&P. Railroad Right-of-Way and the SW/4 NE/4 SE/4 and the S/2 NW/4 SE/4 and the S/2 SE/4  
 NET ACRES: 0.6602

BOOK/PAGE: 397/575  
 LESSOR: Anthony Charles Royett  
 LESSEE: Land Services, Inc.  
 DATED: 4/9/2004  
 DESCRIPTION: E/2 NE/4 SE/4 less and except 2.25 acres for C.R.I.&P. Railroad Right-of-Way and the SW/4 NE/4 SE/4 and the S/2 NW/4 SE/4 and the S/2 SE/4  
 NET ACRES: 0.2112

BOOK/PAGE: 397/558  
 LESSOR: The Stanley Huser Jr. and Dora Yvonne Huser Revocable Living Trust  
 LESSEE: Land Services, Inc.  
 DATED: 3/19/2004  
 DESCRIPTION: NW/4 NE/4 SE/4 less and except .37 acres for C.R.I.&P. Railroad Right-of-Way and the N/2 NW/4 SE/4  
 NET ACRES: 9.8766

BOOK/PAGE: 397/565  
 LESSOR: Kenneth Dean VanDevoer and Joan VanDevoer, H&W  
 LESSEE: Land Services, Inc.  
 DATED: 3/19/2004  
 DESCRIPTION: SE/4 of Lot 1 and the N/2 NE/4 SE/4 NE/4  
 NET ACRES: 0.5555

BOOK/PAGE: 397/564  
 LESSOR: Patricia A. Collard and Carl Collard, wife and husband  
 LESSEE: Land Services, Inc.  
 DATED: 3/19/2004  
 DESCRIPTION: SE/4 of Lot 1 and the N/2 NE/4 SE/4 NE/4  
 NET ACRES: 0.5556

BOOK/PAGE: 397/562  
 LESSOR: Odessa M. Martin and Jerry Martin, wife and husband  
 LESSEE: Land Services, Inc.  
 DATED: 3/19/2004  
 DESCRIPTION: SE/4 of Lot 1 and the N/2 NE/4 SE/4 NE/4  
 NET ACRES: 0.5556

# Section 14, Township 5 North, Range 11 East, Hughes County, Oklahoma

BOOK/PAGE: 991/386  
 LESSOR: Beatrice E. Kallas, a married woman dealing in her sole and separate property  
 LESSEE: Land Services, Inc.  
 DATED: 12/30/2003  
 DESCRIPTION: NE/4 NE/4 & E/2 NW/4 NE/4  
 NET ACRES: 15.0000

BOOK/PAGE: 992/375  
 LESSOR: Stewart V. Horn and Deborah R. Horn, Husband and Wife  
 LESSEE: Land Services, Inc.  
 DATED: 1/14/2004  
 DESCRIPTION: NW/4 SW/4 & W/2 W/2 SE/4, less 1.52 acres for C.R.I.&P. Railroad Right-of-Way  
 NET ACRES: 13.0767

BOOK/PAGE: 991/388  
 LESSOR: The Charles W. Casey and Rayard S. Casey Revocable Living Trust u/d/o  
 LESSEE: Land Services, Inc.  
 DATED: 12/30/2003  
 DESCRIPTION: NW/4 SW/4 & W/2 W/2 SE/4, less 1.52 acres for C.R.I.&P. Railroad Right-of-Way  
 NET ACRES: 13.0767

BOOK/PAGE: 992/373  
 LESSOR: Stewart V. Horn and Deborah R. Horn, Husband and Wife  
 LESSEE: Land Services, Inc.  
 DATED: 1/14/2004  
 DESCRIPTION: NW/4 & the W/2 W/2 NE/4  
 NET ACRES: 46.2500

BOOK/PAGE: 992/652  
 LESSOR: Alan Travis and Mary Travis, Husband and Wife  
 LESSEE: Land Services, Inc.  
 DATED: 1/27/2004  
 DESCRIPTION: SW/4 SW/4 & W/2 SE/4 SW/4  
 NET ACRES: 52.9500

BOOK/PAGE: 989/843  
 LESSOR: Anna M. Harrington, a married woman dealing in her sole and separate property  
 LESSEE: Land Services, Inc.  
 DATED: 12/30/2003  
 DESCRIPTION: W/2 NW/4  
 NET ACRES: 20.0000

BOOK/PAGE: 992/377  
 LESSOR: Juanita Irwin, a single woman  
 LESSEE: Land Services, Inc.  
 DATED: 1/6/2004  
 DESCRIPTION: NW/4 SW/4  
 NET ACRES: 0.6546

BOOK/PAGE: 995/72  
LESSOR: H.C. Hutchinson, Jr., a married man dealing in his sole and separate property  
LESSEE: Land Services, Inc.  
DATED: 3/1/2004  
DESCRIPTION: NW/4 SW/4  
NET ACRES: 0.5822

BOOK/PAGE: 995/70  
LESSOR: Geraldine Byars, a widow, Phillip Cavanaugh Byars, a single man, David Bruce Byars and Richard Camp Byars, both married men dealing in their sole and separate property  
LESSEE: Land Services, Inc.  
DATED: 3/1/2004  
DESCRIPTION: NW/4 SW/4  
NET ACRES: 0.6550

BOOK/PAGE: 989/449  
LESSOR: Mary Nell Browser and Donald P. Browser, Co-Trustees of the Mary Nell Browser Revocable Living Trust dated April 8<sup>th</sup>, 1993  
LESSEE: Land Services, Inc.  
DATED: 1/6/2004  
DESCRIPTION: NW/4 SW/4  
NET ACRES: 1.35913

BOOK/PAGE: 989/447  
LESSOR: Donald P. Browser and Mary Nell Browser, Co-Trustees of the Mary Nell Browser Revocable Living Trust dated April 8<sup>th</sup>, 1993  
LESSEE: Land Services, Inc.  
DATED: 1/6/2004  
DESCRIPTION: NW/4 SW/4  
NET ACRES: 1.35913

BOOK/PAGE: 995/74  
LESSOR: B.J. Turner  
LESSEE: Land Services, Inc.  
DATED: 3/1/2004  
DESCRIPTION: S/2 SE/4 SE/4 less and except 1.71 acres for C.R.I.&P. Railroad Right-of-Way & E/2 SW/4 SE/4 less and except 1.54 acres for C.R.I.&P. Railroad Right-of-Way  
NET ACRES: 5.0000

BOOK/PAGE: 990/310  
LESSOR: Vicki L. Blavins, a married woman dealing in her sole and separate property  
LESSEE: Land Services, Inc.  
DATED: 1/28/2004  
DESCRIPTION: NE/4 SE/4 less and except 1.45 acres for Railroad Right-of-Way & the E/2 NW/4 SE/4 and all that part of the N/2 SE/4 SE/4 lying North of the Chicago Rock Island Railroad Right-of-Way.  
NET ACRES: 37.2750

BOOK/PAGE: 989/445  
LESSOR: The Incorporated Town of Stuart, Oklahoma  
LESSEE: Land Services, Inc.  
DATED: 1/12/2004  
DESCRIPTION: SE/4 NE/4 & E/2 SW/4 NE/4  
NET ACRES: 60.000

BOOK/PAGE: 990/681  
 LESSOR: Charles P. Hudson, a married man dealing in his sole and separate property  
 LESSEE: Land Services, Inc.  
 DATED: 12/30/2003  
 DESCRIPTION: NE/4 NE/4 & E/2 NW/4 NE/4  
 NET ACRES: 15.000

BOOK/PAGE: 989/558  
 LESSOR: The Charles W. and Dayard S. Casey Revocable Living Trust, w/d/n/ 8/15/97  
 LESSEE: Land Services, Inc.  
 DATED: 12/30/2003  
 DESCRIPTION: W/2 W/2 NE/4 & W/2 NW/4 & NE/4 NW/4 & SW/4 SE/4 NW/4 & NE/4 SE/4 NW/4 & SW/4 NW/4 SE/4 NW/4 & S/2 NW/4 NW/4 SE/4 NW/4 & SE/4 NW/4 & SW/4 NW/4 SE/4 NW/4 & W/2 SW/4 NW/4 NE/4 NW/4 SE/4 NW/4 & W/2 SE/4 NW/4 SE/4 NW/4 & E/2 SE/4 SE/4 NW/4 SE/4 NW/4 & SW/4 NW/4 SE/4 SE/4 NW/4 & E/2 SE/4 NW/4 SE/4 NW/4 & NE/4 NW/4 NW/4 SE/4 NW/4 & E/2 W/2 SE/4 NW/4 NW/4 SE/4 NW/4 & NE/4 NW/4 NW/4 SE/4 NW/4 & E/2 W/2 SE/4 NW/4  
 NET ACRES: 46.250

BOOK/PAGE: 995/666  
 LESSOR: The First National Bank & Trust Co. of Ada, Oklahoma, Trustee of the William G. Peterson Trust w/a 10/13/1975 for the benefit of Marilyn Peterson Gimpel  
 LESSEE: Land Services, Inc.  
 DATED: 2/3/2004  
 DESCRIPTION: NW/4 & NW/4 SE/4 & W/2 NE/4 SE/4 & SW/4 SE/4 NE/4 & NE/4 SW/4 & W/2 SW/4 & All that part of SE/4 SW/4 & SW/4 SE/4 & NW/4 SE/4 SE/4 Lying North of C.R.I.&P. Railroad Right-of-Way  
 NET ACRES: 2.33522

BOOK/PAGE: 995/663  
 LESSOR: The First National Bank & Trust Co. of Ada, Oklahoma, Trustee of the William G. Peterson Trust w/a 10/13/1975 for the benefit of William Norris Peterson  
 LESSEE: Land Services, Inc.  
 DATED: 2/3/2004  
 DESCRIPTION: NW/4 & NW/4 SE/4 & W/2 NE/4 SE/4 & SW/4 SE/4 NE/4 & NE/4 SW/4 & W/2 SW/4 & All that part of SE/4 SW/4 & SW/4 SE/4 & NW/4 SE/4 SE/4 Lying North of C.R.I.&P. Railroad Right-of-Way  
 NET ACRES: 2.33522

BOOK/PAGE: 995/669  
 LESSOR: The First National Bank & Trust Co. of Ada, Oklahoma, Trustee of the William G. Peterson Trust w/a 10/13/1975 for the benefit of Willa Gina Peterson  
 LESSEE: Land Services, Inc.  
 DATED: 2/3/2004  
 DESCRIPTION: NW/4 & NW/4 SE/4 & W/2 NE/4 SE/4 & SW/4 SE/4 NE/4 & NE/4 SW/4 & W/2 SW/4 & All that part of SE/4 SW/4 & SW/4 SE/4 & NW/4 SE/4 SE/4 Lying North of C.R.I.&P. Railroad Right-of-Way  
 NET ACRES: 2.33522

BOOK/PAGE: 993/687  
 LESSOR: Charles W. Short IV  
 LESSEE: Land Services, Inc.  
 DATED: 1/26/2004  
 DESCRIPTION: NW/4 & NW/4 SE/4 & W/2 NE/4 SE/4 & SW/4 SE/4 NE/4 & NE/4 SW/4 & W/2 SW/4 & All that part of SE/4 SW/4 & SW/4 SE/4 & NW/4 SE/4 SE/4 Lying North of C.R.I.&P. Railroad Right-of-Way AND all that part of SE/4 SW/4 & S/2 SE/4 lying south of C.R.I.&P. Railroad Right-of-Way  
 NET ACRES: 9.9473869

BOOK/PAGE: 993/683  
 LESSOR: Dorothy Marie Richardson, Successor Trustee of the Zelta J.M. Richardson & Dorothy Marie Richardson Trust  
 LESSEE: Land Services, Inc.  
 DATED: 2/20/2004  
 DESCRIPTION: NW/4 & NW/4 SE/4 & W/2 NE/4 SE/4 & SW/4 SE/4 NE/4 & NE/4 SW/4 & W/2 SW/4 & All that part of SE/4 SW/4 & SW/4 SE/4 & NW/4 SE/4 SE/4 Lying North of C.R.I.&P. Railroad Right-of-Way  
 NET ACRES: 3.4055388

Section 17, Township 5 North, Range 11 East, Hughes County, Oklahoma

BOOK/PAGE: 996/200  
 LESSOR: W H. Layden, Jr., Trustee of the Mary Ellen Langley Trust  
 LESSEE: BNW, Inc.  
 DATED: 2/25/2004  
 DESCRIPTION: E/2 E/2 SW/4  
 NET ACRES: 15.00

BOOK/PAGE: 994/828  
 LESSOR: Joseph M. Green and Erna Donn Green, Trustees of the Green Family Trust  
 created under instrument dated April 3, 1992  
 LESSEE: BNW, Inc.  
 DATED: 2/26/2004  
 DESCRIPTION: E/2 NE/4 NW/4 & NW/4 NE/4 NW/4  
 NET ACRES: 3.00

BOOK/PAGE: 993/689  
 LESSOR: The Billy Wayne Gorman Family Investment Limited Partnership  
 LESSEE: BNW, Inc.  
 DATED: 2/26/2004  
 DESCRIPTION: E/2 NE/4 NW/4 & NW/4 NE/4 NW/4  
 NET ACRES: 3.00

Section 22, Township 5 North, Range 11 East, Hughes County, Oklahoma

BOOK/PAGE: 996/215  
 LESSOR: Edgar S. Laird a/k/a Edgar Stockton Laird  
 LESSEE: BNW, Inc.  
 DATED: 3/6/2004  
 DESCRIPTION: W/2 NE/4 NE/4 & that part of the NW/4 NE/4 & that part of the E/2 NE/4  
 NE/4 lying South of Coal Creek and the S/2 NE/4  
 NET ACRES: 1.2500

Section 22, Township 5 North, Range 11 East, Hughes County, Oklahoma

Section 22, Township 5 North, Range 11 East, Hughes County, Oklahoma

BOOK/PAGE: 497/585  
 LESSOR: Martha Y. Berman, a widow  
 LESSEE: Land Services, Inc.  
 DATED: 4/19/2004  
 DESCRIPTION: E/2 NW/4 & SW/4 NW/4  
 NET ACRES: 60.000

BOOK/PAGE: 497/582  
 LESSOR: Carol Berman Soroka, as an heir of Charlotte Berman, deceased  
 LESSEE: Land Services, Inc.  
 DATED: 4/19/2004  
 DESCRIPTION: E/2 NW/4 & SW/4 NW/4  
 NET ACRES: 60.000

BOOK/PAGE: 996/208  
LESSOR: William James Pines  
LESSEE: BNW, Inc.  
DATED: 3/6/2004  
DESCRIPTION: W/2 NE/4 NE/4 & that part of the NW/4 NE/4 & that part of the E/2 NE/4  
NE/4 lying South of Coal Creek and the S/2 NE/4  
NET ACRES: 1.83333

BOOK/PAGE: 996/212  
LESSOR: Alan Robert Hyden  
LESSEE: BNW, Inc.  
DATED: 3/6/2004  
DESCRIPTION: W/2 NE/4 NE/4 & that part of the NW/4 NE/4 & that part of the E/2 NE/4  
NE/4 lying South of Coal Creek and the S/2 NE/4  
NET ACRES: 1.83333

BOOK/PAGE: 996/206  
LESSOR: Joyce Hyden  
LESSEE: BNW, Inc.  
DATED: 3/6/2004  
DESCRIPTION: W/2 NE/4 NE/4 & that part of the NW/4 NE/4 & that part of the E/2 NE/4  
NE/4 lying South of Coal Creek and the S/2 NE/4  
NET ACRES: 9.16667

BOOK/PAGE: 996/210  
LESSOR: Margot Sue Grant a/k/a Margot Sue Moore  
LESSEE: BNW, Inc.  
DATED: 3/6/2004  
DESCRIPTION: W/2 NE/4 NE/4 & that part of the NW/4 NE/4 & that part of the E/2 NE/4  
NE/4 lying South of Coal Creek and the S/2 NE/4  
NET ACRES: 1.83333

BOOK/PAGE: 996/217  
LESSOR: Dorothy Marie Richardson, Successor Trustee of the Trust Agreement of  
Zelta J. M. Richardson and Dorothy Marie Richardson  
LESSEE: BNW, Inc.  
DATED: 3/23/2004  
DESCRIPTION: NW/4 NW/4  
NET ACRES: 0.36826

BOOK/PAGE: 998/141  
LESSOR: Michael Allen Kirkpatrick, Successor Trustee of the Stevenson Trust Estate  
Created by Declaration of Trust dated 1-1-1985  
LESSEE: BNW, Inc.  
DATED: 3/20/2004  
DESCRIPTION: NW/4 NW/4  
NET ACRES: 0.37879

BOOK/PAGE: 998/123  
LESSOR: The First National Bank & Trust Co. of Ada, Oklahoma, Trustee of the  
William G. Peterson Trust u/a 10/13/1975 for the benefit of Marilyn Peterson  
Gimpel  
LESSEE: BNW, Inc.  
DATED: 3/20/2004  
DESCRIPTION: NW/4 NW/4  
NET ACRES: 0.25252

BOOK/PAGE: 998/1217  
LESSOR: The First National Bank & Trust Co. of Ada, Oklahoma, Trustee of the  
William G. Peterson Trust w/a 10/13/1975 for the benefit of William Norris  
Peterson  
LESSEE: BNW, Inc.  
DATED: 3/20/2004  
DESCRIPTION: NW/4 NW/4  
NET ACRES: 0.25252

BOOK/PAGE: 998/117  
LESSOR: The First National Bank & Trust Co. of Ada, Oklahoma, Trustee of the  
William G. Peterson Trust w/a 10/13/1975 for the benefit of William Norris  
Peterson  
LESSEE: BNW, Inc.  
DATED: 3/20/2004  
DESCRIPTION: NW/4 NW/4  
NET ACRES: 0.25252

BOOK/PAGE: 996/221  
LESSOR: Laura Ann Allen a/k/a Laura M. Heatley  
LESSEE: BNW, Inc.  
DATED: 3/8/2004  
DESCRIPTION: NW/4 NW/4  
NET ACRES: 5.984849

BOOK/PAGE: 997/582  
LESSOR: Marguerite M. Simonds a/k/a Marguerite Simonds  
LESSEE: BNW, Inc.  
DATED: 3/8/2004  
DESCRIPTION: NW/4 NW/4  
NET ACRES: 5.984849

BOOK/PAGE: 997/575  
LESSOR: Debra Black Otjen  
LESSEE: BNW, Inc.  
DATED: 3/29/2004  
DESCRIPTION: NW/4 NW/4  
NET ACRES: 0.37879

BOOK/PAGE: 997/590  
LESSOR: The English Royalty Company, LLC  
LESSEE: BNW, Inc.  
DATED: 3/23/2004  
DESCRIPTION: NW/4 NW/4  
NET ACRES: 0.36827

BOOK/PAGE: 996/202  
LESSOR: Lula Mae Kelly  
LESSEE: BNW, Inc.  
DATED: 3/15/2004  
DESCRIPTION: NW/4 NW/4  
NET ACRES: 0.75757

BOOK/PAGE: 996/115  
LESSOR: Ernest H. Laird a/k/a Ernest Heath Laird  
LESSEE: BNW, Inc  
DATED: 3/6/2004  
DESCRIPTION: W/2 NE/4 NE/4 & that part of the NW/4 NE/4 & that part of the E/2 NE/4  
NE/4 lying South of Coal Creek and the S/2 NE/4  
NET ACRES: 1.2500

BOOK/PAGE: 997/532  
LESSOR: Julie K. Hyden a/k/a Julie K. Hyden Corson  
LESSEE: BNW, Inc  
DATED: 3/6/2004  
DESCRIPTION: W/2 NE/4 NE/4 & that part of the NW/4 NE/4 & that part of the E/2 NE/4  
NE/4 lying South of Coal Creek and the S/2 NE/4  
NET ACRES: 1.83333

BOOK/PAGE: 997/679  
LESSOR: Carol A. McNitt a/k/a Carol Ann McNitt, Successor Trustee and Linda  
Susan Nunn, Successor Trustee and Donetta Kay Mordough, Successor  
Trustee of the Fern L affis 1997 Living Trust n/d 7/10/1997  
LESSEE: BNW, Inc.  
DATED: 4/19/2004  
DESCRIPTION: That part of the NW/4 NE/4 and that part of the E/2 NE/4 NE/4 lying North  
of Coal Creek and the W/2 NE/4 NE/4 and that part of the NW/4 NE/4 and  
that part of the E/2 NE/4 NE/4 lying South of Coal Creek and the S/2 NE/4  
NET ACRES: 80.000



Section 17, Township 5 North, Range 11 East, Hughes County, Oklahoma

BOOK/PAGE: 997/812  
 LESSOR: Barbara W. Voso  
 LESSEE: BNW, Inc.  
 DATED: 2/23/2004  
 DESCRIPTION: E/2 E/2 SW/4  
 NET ACRES: 1.000

Section 22, Township 5 North, Range 11 East, Hughes County, Oklahoma

BOOK/PAGE: 997/814  
 LESSOR: Michael Robert Pinos  
 LESSEE: BNW, Inc.  
 DATED: 3/6/2004  
 DESCRIPTION: W/2 NE/4 NE/4 and that part of the NW/4 NE/4 and that part of the E/2 NE/4 NE/4 lying South of Coal Creek and the S/2 NE/4  
 NET ACRES: 1.83333

BOOK/PAGE: 998/743  
 LESSOR: Donna Black-Deas  
 LESSEE: BNW, Inc.  
 DATED: 3/29/2004  
 DESCRIPTION: NW/4 NW/4  
 NET ACRES: 0.37879

BOOK/PAGE: 998/747  
 LESSOR: Charles W. Short IV  
 LESSEE: BNW, Inc.  
 DATED: 3/8/2004  
 DESCRIPTION: That part of the NW/4 NE/4 and that part of the E/2 NE/4 NE/4 lying north of Coal Creek and the NW/4 NW/4  
 NET ACRES: 1.11517

BOOK/PAGE: 998/747  
 LESSOR: Tracy Short  
 LESSEE: BNW, Inc.  
 DATED: 3/8/2004  
 DESCRIPTION: That part of the NW/4 NE/4 and that part of the E/2 NE/4 NE/4 lying north of Coal Creek and the NW/4 NW/4  
 NET ACRES: 1.11517

**Section 6, Township 5 North, Range 11 East, Hughes County, Oklahoma**

BOOK/PAGE: 998/772  
 LESSOR: Linda Lou Cunningham, a married woman dealing in her sole and separate property  
 LESSEE: Land Services, Inc.  
 DATED: 4/9/2004  
 DESCRIPTION: E/2 NE/4 SE/4 less and except 2.25 acres for C.R.I.&P. Railroad Right-of-Way and the SW/4 NE/4 SE/4 and the S/2 NW/4 SE/4 and the S/2 SE/4  
 NET ACRES: 2.7992

BOOK/PAGE: 998/729  
 LESSOR: Carol Hailes Yarbrough, A/K/A Carol Hailes, a married woman dealing in her sole and separate property  
 LESSEE: Land Services, Inc.  
 DATED: 4/9/2004  
 DESCRIPTION: E/2 NE/4 SE/4 less and except 2.25 acres for C.R.I.&P. Railroad Right-of-Way and the SW/4 NE/4 SE/4 and the S/2 NW/4 SE/4 and the S/2 SE/4  
 NET ACRES: 0.2112

BOOK/PAGE: 998/727  
 LESSOR: James Marlon Boyett, a married man dealing in his sole and separate property  
 LESSEE: Land Services, Inc.  
 DATED: 4/9/2004  
 DESCRIPTION: E/2 NE/4 SE/4 less and except 2.25 acres for C.R.I.&P. Railroad Right-of-Way and the SW/4 NE/4 SE/4 and the S/2 NW/4 SE/4 and the S/2 SE/4  
 NET ACRES: 2.7992

BOOK/PAGE: 998/731  
 LESSOR: Sgt. Richard Paul Boyett, a married man dealing in his sole and separate property  
 LESSEE: Land Services, Inc.  
 DATED: 4/9/2004  
 DESCRIPTION: E/2 NE/4 SE/4 less and except 2.25 acres for C.R.I.&P. Railroad Right-of-Way and the SW/4 NE/4 SE/4 and the S/2 NW/4 SE/4 and the S/2 SE/4  
 NET ACRES: 0.2112

BOOK/PAGE: 998/735  
 LESSOR: Harrie Hugh Boyett, a married man dealing in his sole and separate property  
 LESSEE: Land Services, Inc.  
 DATED: 4/9/2004  
 DESCRIPTION: E/2 NE/4 SE/4 less and except 2.25 acres for C.R.I.&P. Railroad Right-of-Way and the SW/4 NE/4 SE/4 and the S/2 NW/4 SE/4 and the S/2 SE/4  
 NET ACRES: 4.7003

BOOK/PAGE: 998/737  
LESSOR: Judy S. Rodden, a married woman doing business in her sole and separate property  
LESSEE: Land Services, Inc.  
DATED: 3/19/2004  
DESCRIPTION: E/2 NE/4 SE/4 less and except 2.25 acres for C.R.I.&P. Railroad Right-of-Way and the SW/4 NE/4 SE/4 and the S/2 NW/4 SE/4 and the S/2 SE/4  
NET ACRES: 0.1333

BOOK/PAGE: 998/739  
LESSOR: Dwaine Murray, a married man dealing in his sole and separate property  
LESSEE: Land Services, Inc.  
DATED: 3/19/2004  
DESCRIPTION: E/2 NE/4 SE/4 less and except 2.25 acres for C.R.I.&P. Railroad Right-of-Way and the SW/4 NE/4 SE/4 and the S/2 NW/4 SE/4 and the S/2 SE/4  
NET ACRES: 1.45833

Section 6, Township 5 North, Range 11 East, Hughes County, Oklahoma

BOOK/PAGE: 1000/167  
 LESSOR: Mary Frances Kersten, a widow  
 LESSEE: Land Services, Inc.  
 DATED: 3/19/04  
 DESCRIPTION: SE/4 of Lot 1 and the N/2 NE/4 SE/4 NE/4 and SE/4 SE/4 NE/4 and the S/2 NE/4 SE/4 NE/4  
 NET ACRES: 0.833334

BOOK/PAGE: 1004/508  
 LESSOR: Kathy Welch, a single person  
 LESSEE: Land Services, Inc.  
 DATED: 5/05/04  
 DESCRIPTION: SE/4 of Lot 1 and the N/2 NE/4 SE/4 NE/4 and SE/4 SE/4 NE/4 and the S/2 NE/4 SE/4 NE/4  
 NET ACRES: 0.41666

BOOK/PAGE: 1002/746  
 LESSOR: Juanita V. Bolinger, a widow  
 LESSEE: Land Services, Inc.  
 DATED: 3/19/04  
 DESCRIPTION: SE/4 of Lot 1 and the N/2 NE/4 SE/4 NE/4 and SE/4 SE/4 NE/4 and the S/2 NE/4 SE/4 NE/4  
 NET ACRES: 2.0834

BOOK/PAGE: 1002/748  
 LESSOR: Robert F. Bolinger, a single man  
 LESSEE: Land Services, Inc.  
 DATED: 3/19/04  
 DESCRIPTION: SE/4 of Lot 1 and the N/2 NE/4 SE/4 NE/4 and SE/4 SE/4 NE/4 and the S/2 NE/4 SE/4 NE/4  
 NET ACRES: 0.41668

BOOK/PAGE: 1002/750  
 LESSOR: Kori Kornhaas, a married woman dealing in her sole and separate property  
 LESSEE: Land Services, Inc.  
 DATED: 5/05/04  
 DESCRIPTION: SE/4 of Lot 1 and the N/2 NE/4 SE/4 NE/4 and SE/4 SE/4 NE/4 and the S/2 NE/4 SE/4 NE/4  
 NET ACRES: 0.13889

BOOK/PAGE: 1001/849  
LESSOR: Kelly J. Bell, a married woman dealing in her sole and separate property  
LESSEE: Land Services, Inc.  
DATED: 5/05/04  
DESCRIPTION: SE/4 of Lot 1 and the N/2 NE/4 SE/4 NE/4 and SE/4 SE/4 NE/4 and the S/2 NE/4 SE/4 NE/4  
NET ACRES: 0.13889

BOOK/PAGE: 1000/105  
LESSOR: Nellie Jane Halpin and Thomas D. Halpin, H&W  
LESSEE: Land Services, Inc.  
DATED: 3/19/04  
DESCRIPTION: SE/4 of Lot 1 and the N/2 NE/4 SE/4 NE/4 and SE/4 SE/4 NE/4 and the S/2 NE/4 SE/4 NE/4 and the E/2 NE/4 SE/4 less and except 2.25 acres for C.R.L.&P. Railroad Right-of-Way and the SW/4 NE/4 SE/4 and the S/2 NW/4 SE/4 and the S/2 SE/4  
NET ACRES: 4.3750

BOOK/PAGE: 1000/109  
LESSOR: L. Keith Murray, a single man dealing in his sole and separate property  
LESSEE: Land Services, Inc.  
DATED: 3/26/04  
DESCRIPTION: SE/4 of Lot 1 and the N/2 NE/4 SE/4 NE/4 and SE/4 SE/4 NE/4 and the S/2 NE/4 SE/4 NE/4 and the E/2 NE/4 SE/4 less and except 2.25 acres for C.R.L.&P. Railroad Right-of-Way and the SW/4 NE/4 SE/4 and the S/2 NW/4 SE/4 and the S/2 SE/4  
NET ACRES: 1.45833

BOOK/PAGE: 1000/103  
LESSOR: Greg G. Murray, a single man  
LESSEE: Land Services, Inc.  
DATED: 3/26/04  
DESCRIPTION: SE/4 of Lot 1 and the N/2 NE/4 SE/4 NE/4 and SE/4 SE/4 NE/4 and the S/2 NE/4 SE/4 NE/4 and the E/2 NE/4 SE/4 less and except 2.25 acres for C.R.L.&P. Railroad Right-of-Way and the SW/4 NE/4 SE/4 and the S/2 NW/4 SE/4 and the S/2 SE/4  
NET ACRES: 1.45833

BOOK/PAGE: 1002/740  
LESSOR: Susan K. Silva, a single woman  
LESSEE: Land Services, Inc.  
DATED: 3/06/04  
DESCRIPTION: SE/4 of Lot 1 and the N/2 NE/4 SE/4 NE/4 and SE/4 SE/4 NE/4 and the S/2 NE/4 SE/4 NE/4 and the E/2 NE/4 SE/4 less and except 2.25 acres for C.R.L.&P. Railroad Right-of-Way and the SW/4 NE/4 SE/4 and the S/2 NW/4 SE/4 and the S/2 SE/4  
NET ACRES: 4.3750

BOOK/PAGE: 1002/742  
LESSOR: Sandra K. Heath, a single woman  
LESSEE: Land Services, Inc.  
DATED: 3/19/04  
DESCRIPTION: E/2 NE/4 SE/4 less and except 2.25 acres for C.R.L.&P. Railroad Right-of-Way and the SW/4 NE/4 SE/4 and the S/2 NW/4 SE/4 and the S/2 SE/4  
NET ACRES: 0.2666

BOOK/PAGE: 1005/319  
 LESSOR: Pearl T. Derrick, a widow  
 LESSEE: Land Services, Inc.  
 DATED: 3/19/04  
 DESCRIPTION: SE/4 of Lot 1 and the N/2 NE/4 SE/4 NE/4 and SE/4 SE/4 NE/4 and the S/2 NE/4 SE/4 NE/4 and the E/2 NE/4 SE/4 less and except 2.25 acres for C.R.I.&P. Railroad Right-of-Way and the SW/4 NE/4 SE/4 and the S/2 NW/4 SE/4 and the S/2 SE/4  
 NET ACRES: 4.3750

BOOK/PAGE: 1002/799  
 LESSOR: Leonard Anthony Baker, a married man doing business in his sole and separate property  
 LESSEE: Land Services, Inc.  
 DATED: 3/19/04  
 DESCRIPTION: E/2 NE/4 SE/4 less and except 2.25 acres for C.R.I.&P. Railroad Right-of-Way and the SW/4 NE/4 SE/4 and the S/2 NW/4 SE/4 and the S/2 SE/4  
 NET ACRES: 0.1333

BOOK/PAGE: 1006/499  
 LESSOR: Joyce Davenport  
 LESSEE: Land Services, Inc.  
 DATED: 5/05/04  
 DESCRIPTION: SE/4 of Lot 1 and the N/2 NE/4 SE/4 NE/4 and SE/4 SE/4 NE/4 and the S/2 NE/4 SE/4 NE/4  
 NET ACRES: 0.41666

**Section 22, Township 5 North, Range 11 East, Hughes County, Oklahoma**

BOOK/PAGE: 1000/114  
 LESSOR: Bruce Allan Hall and Deborah Ann Sutton, Successor Trustees of the Hall Family Trust dated 1-01-1991  
 LESSEE: BNW, Inc.  
 DATED: 3/15/2004  
 DESCRIPTION: NW/4 NW/4  
 NET ACRES: 0.757575

BOOK/PAGE: 1000/112  
 LESSOR: Gregg R. Short  
 LESSEE: BNW, Inc.  
 DATED: 3/08/2004  
 DESCRIPTION: That part of the NW/4 NE/4 and that part of the E/2 NE/4 NE/4 lying north of Coal Creek and the NW/4 NW/4.  
 NET ACRES: 1.11517

EXOK #	Lessor	Lessee	Lease Dt	Recorded				Tract	County
				Book	Page	Sec	Twp Rge		
12	Eileen E. Sanders, aka Eileen Sanders, a widow	Jackfork Land, Inc.	8/14/03	982	217	7	8N 12E	Lots 3 and 4	Hughes
43	Victor W. Pryor, Jr., Trustee for William E. Pryor	Jackfork Land, Inc.	8/28/03	985	674	7	8N 12E	W/2 NE/4 & E/2 NW/4	Hughes
48	Gale F. Pryor, as Trustee of the Gale F. Pryor Trust dated February 17, 1995	Jackfork Land, Inc.	8/28/03	985	676	7	8N 12E	W/2 NE/4 & E/2 NW/4	Hughes
700	The Anglin Properties Trust, Carol J. Morgan, Trustee	Jackfork Land, Inc.	4/8/04	998	387	8	8N 12E	NE/4 SE/4	Hughes
694	The Anglin Properties Trust, Carol J. Morgan, Trustee	Jackfork Land, Inc.	4/8/04	998	404	30	8N 12E	Lot 4	Hughes
693	The Anglin Properties Trust, Carol J. Morgan, Trustee	Jackfork Land, Inc.	4/8/04	998	410	3	9N 12E	S/2 NW/4	Hughes
308	Jacqueline Shamel, Trustee of the Snell Heirs Revocable Trust under Trust Indenture dated 12/9/78, as amended	Exok, Inc.	9/17/03	983	188	4	9N 12E	W/2 NE/4 SE/4, SE/4 NE/4 SE/4, S/2 NE/4 SE/4 & SW/4 SE/4	Hughes

17/45

119	Joyce R Campbell, individually & as sole heir of Edith Cook and O.W. Cook, dec.	Jackfork Land, Inc.	8/28/03	986	235	11	9N	12E	SW1/4, S1/2 NW1/4, NW1/4 NE1/4 & E1/2 NE1/4 less and except the West 3 acres of the NE1/4 NE1/4	Hughes
237	Ronald W. Cook	Jackfork Land, Inc.	8/28/03	987	59	11	9N	12E	SW1/4, S1/2 NW1/4, NW1/4 NE1/4 & E1/2 NE1/4 less & except the West 3 acres of the NE1/4 NE1/4	Hughes
310	Jacqueline Shamel, Trustee of the Snell Heirs Revocable Trust under Trust Indenture dated 12/9/78, as amended George C. Glibbins & Kenita L. Glibbins	Exok, Inc.	9/17/03	983	191	11	9N	12E	W 13 ac of W1/2 NW1/4 NE1/4 a/d/a W1/2 W1/2 NW1/4 NE1/4 & W 3 ac of W1/2 E1/2 W1/2 NW1/4 NE1/4	Hughes
614	E.W. Foster, Jr., Trustee of the E. W. Foster, Jr. Living Trust dated the 20th day of November, 1991	Jackfork Land, Inc.	1/28/04	995	323	11	9N	12E	E1/2 SE1/4	Hughes
788		Jackfork Land, Inc.	6/4/04	1004	530	11	9N	12E	NE1/4 NW1/4 & West 13 acres of W1/2 NW1/4 NE1/4	Hughes
789	Sam Truelove	Jackfork Land, Inc.	6/8/04	1002	856	11	9N	12E	E1/2 NE1/4 less a tract beginning at the NW1/4 of NE1/4 NE1/4, thence East 108 feet, thence South 80 rods, thence West 108 feet to the SW1/4 of NE1/4 NE1/4, thence North 80 rods to point of beginning	Hughes

18/45



790	Larry O. Truelove	Jackfork Land, Inc.	6/8/04	1002	854	11	9N	12E	E/2 NE/4 less a tract beginning at the NW/4 of NE/4 NE/4, thence East 108 feet, thence South 80 rods, thence West 108 feet to the SW/4 of NE/4 NE/4, thence North 80 rods to point of beginning	Hughes
305	Jacqueline Shamel, Trustee of the Snell Heirs Revocable Trust under Trust Indenture dated 12/9/78, as amended	Exok, Inc.	9/17/03	983	194	12	9N	12E	W/2 SW/4	Hughes
686	The Anglin Properties Trust, Carol J. Morgan, Trustee	Jackfork Land, Inc.	4/8/04	998	413	12	9N	12E	W/2 SW/4	Hughes
307	Jacqueline Shamel, Trustee of the Snell Heirs Revocable Trust under Trust Indenture dated 12/9/78, as amended	Exok, Inc.	9/17/03	983	197	15	9N	12E	W/2 NW/4, NE/4 NW/4; E/2 SE/4, SW/4 SE/4, NE/4 SW/4; E/2 E/2 NW/4 SW/4 & S/2 SW/4	Hughes
615	George C. Gibbins & Kenita L. Gibbins	Jackfork Land, Inc.	1/28/04	995	325	15	9N	12E	NE/4	Hughes
702	Joseph M. Green and Emma Dean Green, Trustees of the Green Family Trust	Jackfork Land, Inc.	4/15/04	998	623	15	9N	12E	SE/4 NW/4 & S/2 NW/4 SE/4	Hughes

19/45

708	The Billy Wayne Gorman Family Investment Limited Partnership	Jackfork Land, Inc.	4/15/04	999	640	15	9N	12E	SE/4 NW/4 & S/2 NW/4 SE/4	Hughes
820	Billie D. Sieg	Jackfork Land, Inc.	6/26/04	1004	532	15	9N	12E	W/2 NW/4 SW/4	Hughes
832	Margaret Louise Douglass, Trustee of the Margaret Louise Douglass 1985 Revocable Trust, created by Declaration of Trust dated January 3, 1985	Jackfork Land, Inc.	7/14/04	1006	627	15	9N	12E	N/2 NW/4 SE/4	Hughes
833	Phyllis Carnwright	Jackfork Land, Inc.	6/26/04	1006	625	15	9N	12E	W/2 E/2 NW/4 SW/4	Hughes
312	Jacqueline Shamel, Trustee of the Snell Hens Revocable Trust under Trust Indenture dated 12/9/78, as amended	Exok, Inc.	9/17/03	983	200	17	9N	12E	E/2 SE/4	Hughes
333	Robert W. Hutchins, aka Robert Hutchins	Jackfork Land, Inc.	10/22/03	988	64	18	9N	12E	E/2	Hughes
723	Bank of Oklahoma, N.A., Agent for Badger Royalty Company	Jackfork Land, Inc.	5/25/04	1003	351	18	9N	12E	SW/4	Hughes

20/45

724	Alice Badger Dangott & Bank of Oklahoma, N.A., Successor Co-Trustees of the Alice Badger Dangott Trust w/w/o B. J. Badger & the Laura Joan Dangott Trust w/w/o B. J. Badger	Jackfork Land, Inc.	5/25/04	1003	356	18	9N	12E	SW/4	Hughes
616	George C. Gibbins & Kenta L. Gibbins	Jackfork Land, Inc.	1/28/04	995	327	20	9N	12E	NE/4 NW/4 & NW/4 SW/4	Hughes
689	The Anglin Properties Trust, Carol J Morgen, Trustee	Jackfork Land, Inc.	4/8/04	1000	91	21	9N	12E	SW/4 NE/4	Hughes
709	Gary L. Gray & Sherry Gray	Jackfork Land, Inc.	4/16/04			21	9N	12E	E/2 E/2	Hughes
239	Eloise Stammer, Trustee of the Eloise Stammer Revocable Living Trust dated May 29, 1996	Jackfork Land, Inc.	10/10/03	986	663	22	9N	12E	SE/4	Hughes
306	Jacqueline Sharnel, Trustee of the Snell Heirs Revocable Trust under Trust Indenture dated 12/9/78, as amended	Exok, Inc.	9/17/03	983	203	22	9N	12E	N/2, N/2 SW/4, NE/4 SE/4 SW/4 & S/2 SE/4 SW/4	Hughes
355	Gary L. Gray & Sherry Gray, husband & wife	Jackfork Land, Inc.	10/11/03	986	518	22	9N	12E	SE/4	Hughes

356	Robert Randall Meadors, Trustee of the Robert L. Meadors Family Trust	Jackfork Land, Inc.	10/15/03	987	501	22	9N	12E	SE/4	Hughes
364	Rollin B. Harrington & Emily L. Harrington, Co-Trustees of the Rollin B. Harrington & Emily L. Harrington Revocable Trust Agreement dated July 22, 2003	Jackfork Land, Inc.	11/4/03	987	61	22	9N	12E	SW/4 SW/4	Hughes
366	P. and R. Properties, aka P & R Properties, a partnership composed of Patti Meadors Millsap & Robert L. Meadors	Jackfork Land, Inc.	10/15/03	988	68	22	9N	12E	SE/4	Hughes
377	Patti M. Millsap, as Trustee of the Patti M. Millsap Revocable Trust dated the 20th day of January 1999	Jackfork Land, Inc.	10/15/03	988	66	22	9N	12E	SE/4	Hughes
388	Chancey Bad Creek Farm, L.L.C.	Jackfork Land, Inc.	10/30/03	987	496	22	9N	12E	NW/4 SE/4 SW/4	Hughes
405	John R. Hughey, Sole Trustee of the Roberta W. Hughey Revocable Trust w/ta dated 10/16/92	Jackfork Land, Inc.	10/16/03	988	343	22	9N	12E	NW/4 SE/4 SW/4	Hughes
414	Virginia Winters Potter, Trustee of the A. B. Potter Revocable Trust dated December 6, 1991 & amended & restated May 22, 1999	Jackfork Land, Inc.	11/4/03	986	336	22	9N	12E	SW/4 SW/4	Hughes
416	Leslie W. Merritt, MDOP	Jackfork Land, Inc.	11/4/03	987	506	22	9N	12E	SW/4 SW/4	Hughes

22/45

417	Christopher Whittington	Jackfork Land, Inc.	11/4/03	987	503	22	9N	12E	SW/4 SW/4	Hughes
418	Thomas Garth Whittington	Jackfork Land, Inc.	11/4/03	987	498	22	9N	12E	SW/4 SW/4	Hughes
449	Richard C. Whittington	Jackfork Land, Inc.	11/4/03	988	383	22	9N	12E	SW/4 SW/4	Hughes
450	Reed Whittington	Jackfork Land, Inc.	11/4/03	988	380	22	9N	12E	SW/4 SW/4	Hughes
643	Kay Rekestraw	Exok, Inc.	3/1/04	995	12	22	9N	12E	N/2 SW/4	Hughes
682	Jonnie Kennedy, aka Jonnie Gwen Kennedy	Exok, Inc.	3/1/04	998	672	22	9N	12E	N/2 SW/4	Hughes
240	Margaret A. Biggs	Jackfork Land, Inc.	10/6/03	986	659	28	9N	12E	W/2 NE/4	Hughes
311	Jacqueline Shamel, Trustee of the Snell Heirs Revocable Trust under Trust Indenture dated 12/9/78, as amended	Exok, Inc.	9/17/03	983	212	28	9N	12E	W/2 SE/4	Hughes
316	Harris Foundation, Inc.	Jackfork Land, Inc.	10/10/03	986	269	28	9N	12E	E/2 SE/4	Hughes
347	Jeico, Inc. & Margaret Gill Wells	Jackfork Land, Inc.	10/14/03	986	334	28	9N	12E	E/2 NE/4	Hughes
373	James O Standrdge, a/k/a Dallas Standrdge, a widower	Jackfork Land, Inc.	10/21/03	987	263	28	9N	12E	E/2 NE/4	Hughes
415	James B. Wise, a widower	Jackfork Land, Inc.	10/28/03	988	339	28	9N	12E	W/2 NE/4	Hughes
434	Charlotte Hendon, a/k/a Charlotte W.	Jackfork Land, Inc.	10/6/03	988	672	28	9N	12E	W/2 NE/4	Hughes

23/45

458	Phillip A. Cope	Jackfork Land, Inc.	12/15/03	990	27	28	9N	12E	E/2 NE/4	Hughes
499	Ledgel Lawyer	Jackfork Land, Inc.	12/15/03	990	30	28	9N	12E	E/2 NE/4	Hughes
500	Colleen J. Watson	Jackfork Land, Inc.	12/15/03	990	36	28	9N	12E	E/2 NE/4	Hughes
501	Bob Oldacre	Jackfork Land, Inc.	12/15/03	990	33	28	9N	12E	E/2 NE/4	Hughes
530	Cynthia A. Stokes	Jackfork Land, Inc.	12/15/03	991	101	28	9N	12E	E/2 NE/4	Hughes
547	Kathy L. Winborne	Jackfork Land, Inc.	12/15/03	990	296	28	9N	12E	E/2 NE/4	Hughes
548	E. W. Foster, Jr., Trustee of the E. W. Foster, Jr Living Trust dated November 20, 1991	Jackfork Land, Inc.	12/15/03	991	240	28	9N	12E	E/2 NE/4	Hughes
309	Jacqueline Shamel, Trustee of the Snell Hens Revocable Trust under Trust Indenture dated 12/9/78, as amended	Exok, Inc.	9/17/03	983	215	30	9N	12E	Lots 3 & 4 & E/2 SW/4, a/d/a SW/4 & N/2 SE/4	
604	Rickey Alstatt, a/k/a Rickey A. Alstatt	Jackfork Land, Inc.	2/9/04	991	893	30	9N	12E	NE/4	Hughes
607	Thomas N. Berry & Company	Jackfork Land, Inc.	2/9/04	992	859	30	9N	12E	NE/4 & N/2 SE/4	Hughes

24/45

618	Cindy Pharez	Jackfork Land, Inc.	2/9/04	995	329	30	9N	12E	NE/4	Hughes
669	Lorraine R. Douglass, Personal Representative of the Estate of Stephen A. Douglass, dec.	Jackfork Land, Inc.	3/19/04	997	121	35	9N	12E	NW/4 SW/4 SE/4 as to all rights not covered by Oklahoma Corporation Commission Cause Number 960001280, Order Number 401497 dated May 2, 1996	Hughes
672	James B. Douglass	Jackfork Land, Inc.	3/19/04	997	123	35	9N	12E	NW/4 SW/4 SE/4 as to all rights not covered by Oklahoma Corporation Commission Cause Number 960001280, Order Number 401497 dated May 2, 1996	Hughes
816	Sharon J Bell, Trustee of the Marital Trust Under the Last Will and Testament of John Rogers, Jr	Jackfork Land, Inc.	4/7/04	1004	556	35	9N	12E	W/2 W/2 NE/4 SE/4 as to all rights not covered by OCC Cause CD #960001280	Hughes
22	Bennett Cowper, Jr., Trustee of the Mary Joy Cowper Trust for the benefit of Bennett Cowper, Jr	Jackfork Land, Inc.	9/5/03	648	85	1	9N	13E	NE/4 SE/4, S/2 SE/4 & SE/4 SW/4	McIntosh

25/45

87	DCJ Company	Jackfork Land, Inc.	8/25/03	650	185	1	9N 13E	Lots 1 & 2	McIntosh
116	The FSL Company	Jackfork Land, Inc.	8/25/03	650	183	1	9N 13E	Lots 1 & 2	McIntosh
153	Sally Cowper Sheppard, Trustee of the Mary Joy Cowper Trust & the R.B.G. Cowper Trust for the benefit of Sally Cowper Sheppard	Jackfork Land, Inc.	9/12/03	655	411	1	9N 13E	NE/4 SE/4, S/2 SE/4 & SE/4 SW/4	McIntosh
182	Mary B. Gimes, Trustee of the Mary B. Gimes Trust UDT January 1, 1991	Jackfork Land, Inc.	9/19/03	649	455	1	9N 13E	Lots 1 & 2	McIntosh
266	Jane Cowper Henson, Trustee of the Mary Joy Cowper Trust & the R.B.G. Cowper Trust for the benefit of Jane Cowper Henson	Jackfork Land, Inc.	9/8/03	651	190	1	9N 13E	NE/4 SE/4, S/2 SE/4 & SE/4 SW/4	McIntosh
283	Brenda Cowper Smith, Trustee of the Mary Joy Cowper Trust & the R.B.G. Cowper Trust for the benefit of Brenda Cowper Smith	Jackfork Land, Inc.	9/10/03	651	17	1	9N 13E	NE/4 SE/4, S/2 SE/4 & SE/4 SW/4	McIntosh
323	Beverly Ann Brotton	Jackfork Land, Inc.	9/18/03	649	146	1	9N 13E	Lots 1 & 2	McIntosh
420	John Harvey Randel	Jackfork Land, Inc.	11/21/03	655	409	1	9N 13E	SE/4 SW/4, S/2 SE/4 & NE/4 SE/4	McIntosh

26/45



447	Alene A. Tippin, Trustee of the Alene A. Tippin Revocable Living Trust	Jackfork Land, Inc.	12/2/03	656	112	1	9N 13E	S/2 NE/4; NW/4 SE/4; N/2 SW/4 & SW/4 SW/4	McIntosh
475	Phyllis R. Smith	Jackfork Land, Inc.	12/8/03	657	7	1	9N 13E	Lots 3 & 4, S/2 NW/4 & SW/4 SW/4	McIntosh
486	Judith Ann Dobbs, aka Judith Ann Broton Dobbs. Managing Trustee of the Wild Horse Prairie Trust dated 9/27/01	Jackfork Land, Inc.	9/19/03	651	15	1	9N 13E	Lots 1 & 2	McIntosh
496	Jack W. Smith & Peggy J. Smith, husband & wife	Jackfork Land, Inc.	12/8/03	657	3	1	9N 13E	S/2 NE/4, NW/4 SE/4; N/2 SW/4; SW/4 SW/4; Lots 3 & 4 & S/2 NW/4	McIntosh
502	Jimmy D. Smith & Novaleene Smith, husband & wife	Jackfork Land, Inc.	12/8/03	657	5	1	9N 13E	Lots 3 & 4; S/2 NW/4 & SW/4 SW/4	McIntosh
504	Sally A. Broton, Successor Trustee of the William G. Broton Irrevocable Trust dated 9/29/84	Jackfork Land, Inc.	12/3/03	658	496	1	9N 13E	Lots 1 & 2	McIntosh
516	Sally A. Broton, Attorney-in-Fact for Elizabeth M. Broton, Trustee under Restatement of Trust dated 8/16/83	Jackfork Land, Inc.	12/3/03	655	667	1	9N 13E	Lots 1 & 2	McIntosh

531	Mary Jo Fox, Trustee of the Harry E. Broton Subtrust 2 under the Harry E. Broton Trust UDT September 20, 1990	Jackfork Land, Inc.	9/19/03	657	1	1	9N 13E	Lots 1 & 2	McIntosh
551	Danny L. Davis & Carol Davis, husband & wife	Jackfork Land, Inc.	12/8/03	658	231	1	9N 13E	S/2 NE/4; NW/4 SE/4 & N/2 SW/4	McIntosh
29	Bennett Cowper, Jr., Trustee of the Mary Joy Cowper Trust for the benefit of Bennet Cowper, Jr.	Jackfork Land, Inc.	9/5/03	649	131	2	9N 13E	SW/4 & Lots 2 & 3 & SW/4 NE/4 & SE/4 NW/4 & E/2 E/2 of SE 10 acres of Lot 4	McIntosh
274	Jane Cowper Henson, Trustee of the Mary Joy Cowper Trust & the R.B.G. Cowper Trust for the benefit of Jane Cowper Henson	Jackfork Land, Inc.	9/8/03	651	193	2	9N 13E	NE/4 SW/4; NW/4 SW/4; S/2 SW/4; SE/4 NW/4; SW/4 NE/4; Lot 2; Lot 3 & E/2 E/2 SE 10 acres of Lot 4	McIntosh
419	Devin Eush	Jackfork Land, Inc.	11/25/03	652	497	2	9N 13E	North 18.61 acres & Southwest 10 acres & West 5 acres of Southeast 10 acres & West 2.5 acres of East 5 acres of Southeast 10 acres of Lot 4 (a/d/a Lot 4 less & except E/2 E/2 of Southeast 10 acres of Lot 4)	McIntosh
432	Janet Sharp a/k/a Janet S. Sharp	Jackfork Land, Inc.	11/25/03	652	499	2	9N 13E	North 18.61 acres & Southwest 10 acres & West 5 acres of Southeast 10 acres & West 2.5 acres of East 5 acres of Southeast 10 acres of Lot 4 (a/d/a Lot 4 less & except E/2 E/2 of Southeast 10 acres of Lot 4)	McIntosh

28/45

452	Mary Arden Runyan, formerly James	Jackfork Land, Inc.	12/2/03	653	544	2	9N	13E	SW1/4 NW1/4	McIntosh
									North 18.61 acres & Southwest 10 acres & West 5 acres of Southeast 10 acres & West 2.5 acres of East 5 acres of Southeast 10 acres of Lot 4 (adda Lot 4 less & except E1/2 E1/2 of Southeast 10 acres of Lot 4)	
529	Jennifer Wiedemann	Jackfork Land, Inc.	12/15/03	657	9	2	9N	13E		McIntosh
663	Alvin L. Wagner, Jr. & Mary Ann Wagner Giordano, both single persons	Jackfork Land, Inc.	11/24/03	664	443	2	9N	13E	E1/2 SE1/4 & SW1/4 SE1/4	McIntosh
									North 18.71 acres of Lot 1, NE 9.31 acres of Lot 2, East 4.65 acres of NW 9.29 acres of Lot 2, Lot 3, Lot 4, W1/2 SE1/4 and SW1/4 NE1/4 and South 20 acres of Lot 1, South 20 acres of Lot 2, West 4.64 acres of NW 9.29 acres of Lot 2 & S1/2 NW1/4	
35	Bennett Cowper, Jr., Trustee of the Mary Joy Cowper Trust for the benefit of Bennett Cowper, Jr.	Jackfork Land, Inc.	9/5/03	648	88	4	9N	13E		McIntosh
									Lot 2 & S1/2 NW1/4	
166	Sally Cowper Sheppard, Trustee of the Mary Joy Cowper Trust & the R.B.G. Cowper Trust for the benefit of Sally Cowper Sheppard	Jackfork Land, Inc.	9/12/03	655	417	4	9N	13E	Lots 1, 2, 3 & 4; W1/2 SE1/4; SW1/4 NE1/4 & S1/2 NW1/4	McIntosh

29/45

279	Jane Cowper Henson, Trustee of the Mary Joy Cowper Trust & the R.B.G. Cowper Trust for the benefit of Jane Cowper Henson	Jackfork Land, Inc.	9/8/03	651	196	4	9N	13E	Lot 1; Lot 2; Lot 3; Lot 4; W/2 SE/4; SW/4 NE/4 & S/2 NW/4	McIntosh
296	Brenda Cowper Smith, Trustee of the Mary Joy Cowper Trust & the R.B.G. Cowper Trust for the benefit of Brenda Cowper Smith	Jackfork Land, Inc.	9/10/03	651	23	4	9N	13E	Lot 1; Lot 2; Lot 3; Lot 4; W/2 SE/4; SW/4 NE/4 & S/2 NW/4	McIntosh
624	Virginia Grigsby	Jackfork Land, Inc.	2/24/04	660	697	4	9N	13E	SW/4 NE/4; NW/4 SE/4 & SW/4 SE/4	Hughes
658	George C. Warren & Linda K. Warren	Jackfork Land, Inc.	3/15/04	662	452	4	9N	13E	The North 18.71 acres of Lot 1; the Northeast 9.31 acres of Lot 2; the East 4.65 acres of the Northwest 9.29 acres of Lot 2; the South 20 acres of Lot 1; the South 20 acres of Lot 2; SW/4 NE/4; NW/4 SE/4 & SW/4 SE/4	McIntosh
301	Jacqueline Shamel, Trustee of the Snell Heirs Revocable Trust under Trust Indenture dated 12/9/78, as amended	Exok, Inc.	9/17/03	645	602	6	9N	13E		McIntosh
36	Bennett Cowper, Jr., Trustee of the Mary Joy Cowper Trust for the benefit of Bennett Cowper, Jr.	Jackfork Land, Inc.	9/5/03	649	134	7	9N	13E	Lots 1, 2, 3 & 4; E/2 NW/4 & NE/4 SW/4	McIntosh

30/45

167	Sally Cowper Sheppard, Trustee of the Mary Joy Cowper Trust & the R.B.G. Cowper Trust for the benefit of Sally Cowper Sheppard	Jackfork Land, Inc.	9/12/03	657	532	7	9N	13E	Lots 1-4; E/2 NW/4 & NE/4 SW/4	McIntosh
280	Jane Cowper Henson, Trustee of the Mary Joy Cowper Trust & the R.B.G. Cowper Trust for the benefit of Jane Cowper Henson	Jackfork Land, Inc.	9/8/03	657	11	7	9N	13E	Lots 1 - 4; E/2 NW/4 & NE/4 SW/4	McIntosh
297	Brenda Cowper Smith, Trustee of the Mary Joy Cowper Trust & the R.B.G. Cowper Trust for the benefit of Brenda Cowper Smith	Jackfork Land, Inc.	9/10/03	656	114	7	9N	13E	Lots 1, 2, 3 & 4; E/2 NW/4 & NE/4 SW/4	McIntosh
38	Bennett Cowper, Jr., Trustee of the Mary Joy Cowper Trust for the benefit of Bennett Cowper, Jr.	Jackfork Land, Inc.	9/5/03	649	137	9	9N	13E	N/2 NW/4, W/2 SW/4 NW/4; SE/4 NW/4; NE/4; W/2 SE/4; SE/4 SW/4 & W/2 NW/4 SW/4	McIntosh
86	DCJ Company	Jackfork Land, Inc.	8/25/03	650	187	9	9N	13E	E/2 SE/4	McIntosh
115	The FSL Company	Jackfork Land, Inc.	8/25/03	650	189	9	9N	13E	E/2 SE/4	McIntosh

31/45

169	Sally Cowper Sheppard, Trustee of the Mary Joy Cowper Trust & the R.B.G. Cowper Trust for the benefit of Sally Cowper Sheppard	Jackfork Land, Inc.	9/12/03	655	420	9	9N	13E	SE/4 SW/4; SW/4 SE/4; W/2 NW/4 SW/4; W/2 SW/4 NW/4; N/2 NE/4; SE/4 NE/4; SE/4 NW/4; S/2 NE/4; N/2 NW/4 & NW/4 SE/4	McIntosh
282	Jane Cowper Henson, Trustee of the Mary Joy Cowper Trust & the R.B.G. Cowper Trust for the benefit of Jane Cowper Henson	Jackfork Land, Inc.	9/8/03	657	14	9	9N	13E	SE/4 SW/4; SW/4 SE/4; W/2 NW/4 SW/4; S/2 SW/4 NW/4; SE/4 NW/4; S/2 NE/4; N/2 NW/4 & NW/4 SE/4	McIntosh
299	Brenda Cowper Smith, Trustee of the Mary Joy Cowper Trust & the R.B.G. Cowper Trust for the benefit of Brenda Cowper Smith	Jackfork Land, Inc.	9/10/03	651	29	9	9N	13E	SE/4 SW/4; SW/4 SE/4; W/2 NW/4 SW/4; W/2 SW/4 NW/4; N/2 NE/4; SE/4 NE/4; SE/4 NW/4; S/2 NE/4; N/2 NW/4 & NW/4 SE/4	McIntosh
300	Jacqueline Shamel, Trustee of the Snell Heirs Revocable Trust under Trust Indenture dated 12/9/78, as amended	Exok, Inc.	9/17/03	645	605	9	9N	13E	NE/4 SW/4	McIntosh
433	Robert Ransall Meadors, Trustee of the Robert L. Meadors Family Trust	Jackfork Land, Inc.	11/25/03	655	106	9	9N	13E	N/2 N/2 & S/2 NE/4	McIntosh
442	Patti M. Millsap, Trustee of the Patti M. Millsap Revocable Trust dated 1/20/99	Jackfork Land, Inc.	11/5/03	654	609	9	9N	13E	N/2 N/2 & S/2 NE/4	McIntosh

32/45

463	P and R Properties	Jackfork Land, Inc.	11/5/03	657	140	9	9N	13E	N/2 N/2 & S/2 NE/4	McIntosh
23	Bennett Cowper, Jr., Trustee of the Mary Joy Cowper Trust for the benefit of Bennet Cowper, Jr.	Jackfork Land, Inc.	9/5/03	648	94	10	9N	13E	SE/4 NE/4 NW/4, SW/4 NE/4 & W/2 SE/4 NE/4	McIntosh
154	Sally Cowper Sheppard, Trustee of the Mary Joy Cowper Trust & the R.B.G. Cowper Trust for the benefit of Sally Cowper Sheppard	Jackfork Land, Inc.	9/12/03	655	426	10	9N	13E	SE/4 NE/4 NW/4; SW/4 NE/4 & W/2 SE/4 NE/4	McIntosh
267	Jane Cowper Henson, Trustee of the Mary Joy Cowper Trust & the R.B.G. Cowper Trust for the benefit of Jane Cowper Henson	Jackfork Land, Inc.	9/8/03	651	199	10	9N	13E	SE/4 NE/4 NW/4; SW/4 NE/4 & W/2 SE/4 NE/4	McIntosh
284	Brenda Cowper Smith, Trustee of the Mary Joy Cowper Trust & the R.B.G. Cowper Trust for the benefit of Brenda Cowper Smith	Jackfork Land, Inc.	9/10/03	651	32	10	9N	13E	SE/4 NE/4 NW/4; SE/4; SW/4 NE/4 & W/2 SE/4 NE/4	McIntosh
302	Jacqueline Shamel, Trustee of the Snell Heirs Revocable Trust under Trust Indenture dated 12/9/78, as amended	Exok, Inc.	9/17/03	645	608	10	9N	13E	S/2 NE/4 NE/4 NW/4; SE/4 NE/4 NW/4; SE/4 NW/4; SW/4 NE/4; W/2 SE/4 NE/4 & W/2 W/2 E/2 SE/4 NE/4	McIntosh
348	Sally Cowper Sheppard, Trustee of the Mary Joy Cowper Trust & the R.B.G. Cowper Trust for the benefit of Sally Cowper Sheppard	Jackfork Land, Inc.	10/16/03	650	404	10	9N	13E	SE/4 & N/2 NE/4 NE/4 NW/4	McIntosh

33/45

349	Bennett Cowper, Jr., Trustee of the Mary Joy Cowper Trust for the benefit of Bennet Cowper, Jr	Jackfork Land, Inc.	10/16/03	649	695	10	9N	13E	SE/4 & N/2 NE/4 NE/4 NW/4	McIntosh
351	Jane Cowper Henson, Trustee of the Mary Joy Cowper Trust & the R.B.G. Cowper Trust for the benefit of Jane Cowper Henson	Jackfork Land, Inc.	10/16/03	649	92	10	9N	13E	SE/4 & N/2 NE/4 NE/4 NW/4	McIntosh
352	Brenda Cowper Smith, Trustee of the Mary Joy Cowper Trust & the R.B.G. Cowper Trust for the benefit of Brenda Cowper Smith	Jackfork Land, Inc.	10/16/03	649	889	10	9N	13E	SE/4 & N/2 NE/4 NE/4 NW/4	McIntosh
387	Charcey Bad Creek Farm, L.L.C	Jackfork Land, Inc.	10/29/03	652	501	10	9N	13E	W/2 SE/4 NE/4; W/2 W/2 E/2 SE/4 NE/4; SW/4 NE/4; SE/4 NW/4; SE/4 NE/4 NW/4 & S/2 NE/4 NE/4 NW/4	McIntosh
402	George C. Warren & Linda K. Warren, husband & wife	Jackfork Land, Inc.	10/28/03	654	229	10	9N	13E	E/2 E/2 SE/4 NE/4 & E/2 W/2 E/2 SE/4 NE/4	McIntosh
403	John R. Hughey, Trustee of the Roberta W. Hughey Revocable Trust w/ta dated 10/16/92	Jackfork Land, Inc.	10/28/03	654	231	10	9N	13E	W/2 SE/4 NE/4; W/2 W/2 E/2 SE/4 NE/4; SW/4 NE/4; SE/4 NW/4; SE/4 NE/4 NW/4 & S/2 NE/4 NE/4 NW/4	McIntosh

34/45



437	Patti M. Millsap, Trustee of the Patti M. Millsap Revocable Trust dated 1/20/99	Jackfork Land, Inc.	11/5/03	654	611	10	9N	13E	W/2 SE/4 NE/4; W/2 W/2 E/2 SE/4 NE/4; SW/4 NE/4; SE/4 NW/4; SE/4 NE/4 NW/4 & S/2 NE/4 NE/4 NW/4	McIntosh
24	Bennett Cowper, Jr., Trustee of the Mary Joy Cowper Trust for the benefit of Bennet Cowper, Jr.	Jackfork Land, Inc.	9/5/03	648	97	11	9N	13E	SW/4, SW/4 NE/4, NE/4 NW/4, NW/4 NW/4 & S/2 NW/4	McIntosh
155	Sally Cowper Sheppard, Trustee of the Mary Joy Cowper Trust & the R.B.G. Cowper Trust for the benefit of Sally Cowper Sheppard	Jackfork Land, Inc.	9/12/03	655	423	11	9N	13E	SW/4	McIntosh
268	Jane Cowper Henson, Trustee of the Mary Joy Cowper Trust & the R.B.G. Cowper Trust for the benefit of Jane Cowper Henson	Jackfork Land, Inc.	9/8/03	651	202	11	9N	13E	SW/4, SW/4 NE/4; NE/4 NW/4; NW/4 NW/4 & S/2 NW/4	McIntosh
285	Brenda Cowper Smith, Trustee of the Mary Joy Cowper Trust & the R.B.G. Cowper Trust for the benefit of Brenda Cowper Smith	Jackfork Land, Inc.	9/10/03	651	35	11	9N	13E	SW/4	McIntosh
320	Melvin E. Sims	Jackfork Land, Inc.	10/16/03	652	25	11	9N	13E	NW/4	McIntosh
345	Seldon Dean Sims	Jackfork Land, Inc.	10/14/03	652	23	11	9N	13E	NW/4	McIntosh
685	P and R Properties	Jackfork Land, Inc.	4/12/04	669	233	11	9N	13E	SW/4	McIntosh

35/45

25	Bennett Cowper, Jr., Trustee of the Mary Joy Cowper Trust for the benefit of Bennet Cowper, Jr.	Jackfork Land, Inc.	9/5/03	648	100	12	9N	13E	NW/4	McIntosh
269	Jane Cowper Henson, Trustee of the Mary Joy Cowper Trust & the R.B.G. Cowper Trust for the benefit of Jane Cowper Henson	Jackfork Land, Inc.	9/8/03	651	205	12	9N	13E	NW/4	McIntosh
26	Bennett Cowper, Jr., Trustee of the Mary Joy Cowper Trust for the benefit of Bennet Cowper, Jr.	Jackfork Land, Inc.	9/5/03	648	103	15	9N	13E	N/2 SW/4 East of Turnpike, S/2 NW/4 SE/4, N/2 NW/4, SE/4 SE/4, SW/4 SE/4 & E/2 SE/4 SW/4	McIntosh
156	Sally Cowper Sheppard, Trustee of the Mary Joy Cowper Trust & the R.B.G. Cowper Trust for the benefit of Sally Cowper Sheppard	Jackfork Land, Inc.	9/12/03	655	429	15	9N	13E	N/2 SW/4 East of Turnpike, S/2 NW/4 SE/4, N/2 NW/4, SE/4 SE/4, SW/4 SE/4 & E/2 SE/4 SW/4	McIntosh
270	Jane Cowper Henson, Trustee of the Mary Joy Cowper Trust & the R.B.G. Cowper Trust for the benefit of Jane Cowper Henson	Jackfork Land, Inc.	9/8/03	651	208	15	9N	13E	N/2 SW/4 East of Turnpike, S/2 NW/4 SE/4, N/2 NW/4, SE/4 SE/4, SW/4 SE/4 & E/2 SE/4 SW/4	McIntosh
286	Brenda Cowper Smith, Trustee of the Mary Joy Cowper Trust & the R.B.G. Cowper Trust for the benefit of Brenda Cowper Smith	Jackfork Land, Inc.	9/10/03	656	117	15	9N	13E	N/2 SW/4 East of Turnpike, S/2 NW/4 SE/4, N/2 SW/4 NE/4, SE/4 NE/4, N/2 NW/4, SE/4 SE/4, SW/4 SE/4, E/2 SE/4 SW/4 & N/2 NE/4 less the North 630 feet of the East 208 feet thereof	McIntosh

36/45

350	Bennett Cowper, Jr., Trustee of the Mary Joy Cowper Trust for the benefit of Bennett Cowper, Jr.	Jackfork Land, Inc.	10/23/03	650	442	15	9N	13E	N/2 NE/4 & SE/4 NE/4 & N/2 SW/4 NE/4	McIntosh
353	Sally Cowper Sheppard, Trustee of the Mary Joy Cowper Trust & the R.B.G. Cowper Trust for the benefit of Sally Cowper Sheppard	Jackfork Land, Inc.	10/23/03	650	445	15	9N	13E	N/2 NE/4; SE/4 NE/4 & N/2 SW/4 NE/4	McIntosh
362	Bonnie L. Smith, Trustee of the Ireland L. Smith and Bonnie L. Smith Revocable Living Trust	Jackfork Land, Inc.	11/3/03	652	503	15	9N	13E	NE/4 SE/4; S/2 SW/4 NE/4 & N/2 NW/4 SE/4	McIntosh
376	David R. Schaal, surviving joint tenants	Jackfork Land, Inc.	10/30/03	652	505	15	9N	13E	SW/4 NW/4	McIntosh
400	Jane Cowper Henson, Trustee of the Mary Joy Cowper Trust & the R.B.G. Cowper Trust for the benefit of Jane Cowper Henson	Jackfork Land, Inc.	10/23/03	651	231	15	9N	13E	N/2 NE/4; SE/4 NE/4 & N/2 SW/4 NE/4	McIntosh
404	Donald L. Ridge & Mary S. Ridge, husband & wife	Jackfork Land, Inc.	11/14/03	654	233	15	9N	13E	NE/4 SE/4, S/2 SW/4 NE/4 & N/2 NW/4 SE/4	McIntosh

423	Robert Randall Meadors, Trustee of the Robert L. Meadors Family Trust	Jackfork Land, Inc.	11/25/03	655	110	15	9N	13E	N/2 NW/4	McIntosh
424	Patti M. Millsap, Trustee of the Patti M. Millsap Revocable Trust	Jackfork Land, Inc.	11/25/03	655	108	15	9N	13E	N/2 NW/4	McIntosh
425	Albert C. Ridge & Patti M. Ridge, husband & wife	Jackfork Land, Inc.	11/12/03	652	507	15	9N	13E	NE/4 SE/4; S/2 SW/4 NE/4 & N/2 NW/4 SE/4	McIntosh
460	P and R Properties	Jackfork Land, Inc.	11/5/03	657	143	15	9N	13E	SE/4 SE/4 & N/2 NW/4	McIntosh
473	Skye B. Castle	Jackfork Land, Inc.	11/17/03	657	146	15	9N	13E	S/2 SW/4 SW/4 & W/2 SE/4 SW/4	McIntosh
27	Bennett Cowper, Jr., Trustee of the Mary Joy Cowper Trust for the benefit of Bennet Cowper, Jr.	Jackfork Land, Inc.	9/5/03	648	106	16	9N	13E	NW/4, NW/4 NE/4, N/2 SE/4, NE/4 SW/4, SW/4 NE/4, NE/4 NE/4 & SE/4 NE/4	McIntosh
157	Sally Cowper Sheppard, Trustee of the Mary Joy Cowper Trust & the R.B.G. Cowper Trust for the benefit of Sally Cowper Sheppard	Jackfork Land, Inc.	9/12/03	655	432	16	9N	13E	NW/4; NW/4 NE/4; N/2 SE/4; NE/4 SW/4; SW/4 NE/4; NE/4 NE/4 & SE/4 NE/4	McIntosh
271	Jane Cowper Henson, Trustee of the Mary Joy Cowper Trust & the R.B.G. Cowper Trust for the benefit of Jane Cowper Henson	Jackfork Land, Inc.	9/8/03	651	234	16	9N	13E	NW/4; NW/4 NE/4; N/2 SE/4; NE/4 SW/4; SW/4 NE/4; NE/4 NE/4 & SE/4 NE/4	McIntosh

287	Brenda Cowper Smith, Trustee of the Mary Joy Cowper Trust & the R.B.G. Cowper Trust for the benefit of Brenda Cowper Smith	Jackfork Land, Inc.	9/10/03	651	41	16	9N	13E	NW/4; NW/4 NE/4; N/2 SE/4; NE/4 SW/4; SW/4 NE/4; NE/4 NE/4 & SE/4 NE/4	McIntosh
426	Patti M. Millsap, Trustee of the Patti M. Millsap Revocable Trust dated 1/20/99	Jackfork Land, Inc.	11/19/03	655	112	16	9N	13E	NW/4 NE/4; NW/4; SW/4 NE/4; N/2 SE/4 & NE/4 SW/4	McIntosh
528	Harmeko Oil Company	Jackfork Land, Inc.	12/9/03	657	17	16	9N	13E	SW/4 NE/4; N/2 SE/4 & NE/4 SW/4 NW/4 NE/4; NW/4; SW/4 NE/4; N/2 SE/4 & NE/4 SW/4	McIntosh
687	P and R Properties	Jackfork Land, Inc.	4/12/04	671	52	16	9N	13E		McIntosh
19	Bennett Cowper, Jr., Trustee of the Mary Joy Cowper Trust for the benefit of Bennet Cowper, Jr.	Jackfork Land, Inc.	8/27/03	649	701	19	9N	13E	Lots 2, 3 & 4, NE/4 SW/4, E/2 SE/4, E/2 SW/4 SE/4, E/2 W/2 SW/4 SE/4 & N/2 SE/4 SW/4	McIntosh
21	Sally Cowper Sheppard, Trustee of the Mary Joy Cowper Trust & the R.B.G. Cowper Trust for the benefit of Sally Cowper Sheppard	Jackfork Land, Inc.	8/27/03	655	441	19	9N	13E	Lots 2, 3, 4, NE/4 SW/4, E/2 SE/4, NW/4 SE/4, E/2 SW/4 SE/4, E/2 W/2 SW/4 SE/4 & N/2 SE/4 SW/4	McIntosh
319	Brenda Cowper Smith, Trustee of the Mary Joy Cowper Trust & the R.B.G. Cowper Trust for the benefit of Brenda Cowper Smith	Jackfork Land, Inc.	8/27/03	650	448	19	9N	13E	Lots 2, 3 & 4, NE/4 SW/4, E/2 SE/4, NW/4 SE/4, E/2 SW/4 SE/4, E/2 W/2 SW/4 SE/4 & N/2 SE/4 SW/4	McIntosh

39/45

360	Jane Cowper Henson, Trustee of the Mary Joy Cowper Trust & the R.B.G. Cowper Trust for the benefit of Jane Cowper Henson	Jackfork Land, Inc.	8/27/03	651	215	19	9N	13E	Lot 2, Lot 3 & Lot 4; NE/4 SW/4; E/2 SE/4; NW/4 SE/4; E/2 SW/4 SE/4; E/2 W/2 SW/4 SE/4 & N/2 SE/4 SW/4	McIntosh
30	Bennett Cowper, Jr., Trustee of the Mary Joy Cowper Trust for the benefit of Bennet Cowper, Jr.	Jackfork Land, Inc.	9/5/03	648	112	22	9N	13E	NW/4 NE/4, E/2 NE/4 NE/4 NW/4, E/2 SE/4 NW/4, E/2 SE/4 NE/4 NW/4, S/2 NW/4 SE/4 & SW/4 SE/4	McIntosh
161	Sally Cowper Sheppard, Trustee of the Mary Joy Cowper Trust & the R.B.G. Cowper Trust for the benefit of Sally Cowper Sheppard	Jackfork Land, Inc.	9/12/03	655	444	22	9N	13E	NW/4 NE/4; E/2 NE/4 NE/4 NW/4; E/2 SE/4 NW/4, E/2 SE/4 NE/4 NW/4; S/2 NW/4 SE/4 & SW/4 SE/4	McIntosh
291	Brenda Cowper Smith, Trustee of the Mary Joy Cowper Trust & the R.B.G. Cowper Trust for the benefit of Brenda Cowper Smith	Jackfork Land, Inc.	9/10/03	651	50	22	9N	13E	NW/4 NE/4; E/2 NE/4 NE/4 NW/4; E/2 SE/4 NW/4; E/2 SE/4 NE/4 NW/4; S/2 NW/4 SE/4 & SW/4 SE/4	McIntosh
354	Jane Cowper Henson, Trustee of the Mary Joy Cowper Trust & the R.B.G. Cowper Trust for the benefit of Jane Cowper Henson	Jackfork Land, Inc.	9/8/03	651	218	22	9N	13E	NW/4 NE/4; E/2 NE/4 NE/4 NW/4; E/2 SE/4 NW/4; E/2 SE/4 NE/4 NW/4; S/2 NW/4 SE/4 & SW/4 SE/4	McIntosh
474	Skye B. Castle	Jackfork Land, Inc.	10/3/03	657	154	22	9N	13E	SW/4 SE/4; NE/4 NE/4, N/2 SW/4 NE/4 & E/2 SE/4 NE/4 NW/4	McIntosh

40/45

31	Bennett Cowper, Jr., Trustee of the Mary Joy Cowper Trust for the benefit of Bennet Cowper, Jr.	Jackfork Land, Inc.	9/5/03	649	140	23	9N	13E	N/2 NW/4 NW/4; SW/4 NW/4; E/2 SE/4; SW/4 SE/4 & S/2 NW/4 NW/4	McIntosh
711	Ruby Lee York, Trustee of the Bessie C. Tabor Trust dated 8/31/87	Jackfork Land, Inc.	4/29/04	669	360	36	9N	13E	W/2 NE/4	McIntosh
125	Florence P. Sutton, MDOP	Jackfork Land, Inc.	8/29/03	655	614	1	9N	14E	SW/4 SW/4	McIntosh
138	Rollin B. Harrington & Emily L. Harrington, Co-Trustees of the Rollin B. & Emily L. Harrington Revocable Trust Agreement dated July 22, 2003	Jackfork Land, Inc.	8/28/03	655	458	1	9N	14E	SW/4 SW/4	McIntosh
170	Christopher Whittington	Jackfork Land, Inc.	9/10/03	649	704	1	9N	14E	SW/4 SW/4	McIntosh
213	Thomas Garth Whittington	Jackfork Land, Inc.	9/10/03	650	451	1	9N	14E	SW/4 SW/4	McIntosh
225	Richard C. Whittington	Jackfork Land, Inc.	9/10/03	650	191	1	9N	14E	SW/4 SW/4	McIntosh
380	Leslie W. Merritt, MDOP	Jackfork Land, Inc.	10/2/03	651	243	1	9N	14E	SW/4 SW/4	McIntosh
394	Reed Whittington, a single man	Jackfork Land, Inc.	10/9/03	652	27	1	9N	14E	SW/4 SW/4	McIntosh
654	Virginia Winters Potter, Trustee of the A. B. Potter Revocable Trust dated December 6, 1991 & amended & restated May 22, 1999	Jackfork Land, Inc.	9/2/03	650	407	1	9N	14E	SW/4 SW/4	McIntosh

41/45

127	Florence P. Sutton, MDOP	Jackfork Land, Inc.	8/29/03	655	635	11	9N	14E	SW/4	NW/4, SW/4 & SW/4	SE/4 McIntosh
140	Rollin B. Harrington & Emily L. Harrington, Co-Trustees of the Rollin B. & Emily L. Harrington Revocable Trust Agreement dated July 22, 2003	Jackfork Land, Inc.	8/28/03	655	483	11	9N	14E	SW/4	NW/4, SW/4 & SW/4	SE/4 McIntosh
172	Christopher Whittington	Jackfork Land, Inc.	9/10/03	649	725	11	9N	14E	SW/4	NE/4, NW/4, SW/4 & SW/4	SE/4 McIntosh
215	Thomas Garth Whittington	Jackfork Land, Inc.	9/10/03	650	472	11	9N	14E	SW/4	NE/4, NW/4, SW/4 & SW/4	SE/4 McIntosh
227	Richard C. Whittington	Jackfork Land, Inc.	9/10/03	650	216	11	9N	14E	SW/4	NE/4, NW/4, SW/4 & SW/4	SE/4 McIntosh
257	Virginia Winters Potter, Trustee of the A. B. Potter Revocable Trust did December 6, 1991 & amended & restated May 22, 1997	Jackfork Land, Inc.	9/2/03	650	428	11	9N	14E	SW/4	NE/4, NW/4, SW/4 & SW/4	SE/4 McIntosh
382	Leslie W. Merritt, MDOP	Jackfork Land, Inc.	10/2/03	651	261	11	9N	14E	SW/4	NE/4, NW/4, SW/4 & SW/4	SE/4 McIntosh
396	Reed Whittington, a single man	Jackfork Land, Inc.	10/9/03	652	46	11	9N	14E	SW/4	NE/4, NW/4, SW/4 & SW/4	SE/4 McIntosh

42/45



421	Doyle Rule & Mary E. Rule, husband & wife	Jackfork Land, Inc.	11/24/03	655	121	11	9N	14E	N/2 SE/4	McIntosh
435	Conatser, husband & wife	Jackfork Land, Inc.	10/29/03	655	447	11	9N	14E	SE/4 SE/4	McIntosh
55	Michael Hunter Saltzman, a single person	Jackfork Land, Inc.	8/28/03	649	463	12	9N	14E	NE/4 SW/4	McIntosh
56	Gordon Parker Saltzman, Jr. and Lynda Saltzman, husband & wife	Jackfork Land, Inc.	8/28/03	649	461	12	9N	14E	NE/4 SW/4	McIntosh
67	DCJ Company	Jackfork Land, Inc.	8/25/03	650	232	16	9N	14E	SE/4	McIntosh
96	The FSL Company	Jackfork Land, Inc.	8/25/03	650	230	16	9N	14E	SE/4	McIntosh
185	Mary B. Gimes, Trustee of the Mary B. Gimes Trust UDT January 1, 1991	Jackfork Land, Inc.	10/6/03	650	234	16	9N	14E	SE/4	McIntosh
325	Beverly Ann Broton	Jackfork Land, Inc.	9/18/03	649	154	16	9N	14E	SE/4	McIntosh
488	Judith Ann Dobbis, aka Judith Ann Broton Dobbis, Managing Trustee of	Jackfork Land, Inc.	9/19/03	651	60	16	9N	14E	SE/4	McIntosh

43/45

506	Sally A. Broton, Successor Trustee of the William G. Broton Irrevocable	Jackfork Land, Inc.	12/3/03	655	491	16	9N	14E	SE/4	McIntosh
518	Elizabeth M. Broton, Trustee under Restatement of Trust dated 8/16/83	Jackfork Land, Inc.	12/3/03	655	675	16	9N	14E	SE/4	McIntosh
533	Broton Subtrust 2 under the Harry E. Broton Trust UDT September 20,	Jackfork Land, Inc.	9/19/03	657	33	16	9N	14E	SE/4	McIntosh

44/45

## Exhibit "A" (cont)

Section 10, Township 5 North, Range 11 East, Hughes County, Oklahoma

BOOK/PAGE: 988/328  
LESSOR: Karl and June Martin Revocable Trust dated June 25, 1984, June  
Scarborough Martin, Sole Trustee  
LESSEE: Land Services, Inc.  
DATED: 12/02/2003  
DESCRIPTION: E/2  
NET ACRES: 71.1111

Section 34, Township 6 North, Range 11 East, Hughes County, Oklahoma

BOOK/PAGE: 946/346  
LESSOR: Loren Montgomery Holmes and Shirley Holmes  
LESSEE: Randal Petroleum Corp.  
DATED: 5/18/2001  
DESCRIPTION: S/2  
NET ACRES: 160.000

BOOK/PAGE: 946/346  
LESSOR: Leah Lorraine Ring  
LESSEE: Randal Petroleum Corp.  
DATED: 5/18/2001  
DESCRIPTION: S/2  
NET ACRES: 160.000

BOOK/PAGE: 988/301  
LESSOR: Loren Montgomery Holmes and Shirley Holmes  
LESSEE: Randal Petroleum Corp.  
DATED: 11/25/2003  
DESCRIPTION: S/2  
NET ACRES: 160.000

BOOK/PAGE: 988/303  
LESSOR: Leah Lorraine Ring  
LESSEE: Randal Petroleum Corp.  
DATED: 11/25/2003  
DESCRIPTION: S/2  
NET ACRES: 160.000

EXHIBIT "B"

Nicole #1-23	S/2 Section 23-7N-11E	Hughes County, OK
Dylan #1-24	S/2 Section 24-7N-11E	Hughes County, OK
Peyton #1-25	N/2 Section 25-7N-11E	Hughes County, OK
Gray #1-22H	Section 22-9N-12E	Hughes County, OK

EXHIBIT "C"

Fix #1-14	SE/4	Section 14-8N-12E	Hughes County, OK
Betsey #1-23	NE/4	Section 23-8N-12E	Hughes County, OK

EXHIBIT "D"

Ellis #1-15      Section 15-5N-11E      Hughes County, Oklahoma

506	Sally A. Broton, Successor Trustee of the William G. Broton Irrevocable	Jackfork Land, Inc.	12/3/03	655	491	16	9N	14E	SE/4	McIntosh
518	Elizabeth M. Broton, Trustee under Restatement of Trust dated 8/16/83	Jackfork Land, Inc.	12/3/03	655	675	16	9N	14E	SE/4	McIntosh
533	Broton Subtrust 2 under the Harry E. Broton Trust UDT September 20,	Jackfork Land, Inc.	9/19/03	657	33	16	9N	14E	SE/4	McIntosh

\*,

11/4/05